# PRELIMINARY DEVELOPMENT PLANS FOR PROPOSED

# GRANITE KNOLLS PARK

SOLAR DEVELOPMENT 2975 STONEY STREET MOHEGAN LAKE, NEW YORK

PROJECT CONTACTS

CIVIL ENGINEER

BERGMANN
2 WINNERS CIRCLE, SUITE 102
ALBANY, NY 12205
CONTACT: ERIC REDDING, PE

APPLICANT
HESP SOLAR, LLC
400 RELLA BOULEVARD, SUITE 160
SUFFERN, NY 10901
CONTACT: SUSAN BRODIE
PHONE: 845.405.0600

ELECTRICAL ENGINEER
BERGMANN
280 EAST BROAD STREET #200
ROCHESTER, NY 14604
CONTACT: KATHLEEN CONNOLLY
PHONE: 585.498.7943

OWNER

TOWN OF YORKTOWN PARKLAND 2975 STONEY STREET MOHEGAN LAKE, NY 10547



SITE LOCATION MAP

DRAWING INDEX			
DRAWING NO.	DRAWING TITLE	SHEET NO.	
C000	COVER	1	
C001	GENERAL NOTES	2	
C002	AREA PARCEL PLAN	3	
C003	EXISTING CONDITIONS PLAN	4	
C004	OVERALL SITE PLAN	5	
C005	SITE PLAN	6	
C006	GRADING PLAN	7	
C007	GRADING PLAN DETAILS	8	
C008 LANDSCAPING/ TREE 9 MITIGATION SITE PLAN		9	
C009	LIGHTING PLAN 1		
C010	C010 DETAILS I 11		
C011	DETAILS II	12	



2 Winners Circle, Suite 102 Albany, NY 12205 www.bergmannpc.com office: 518.862.0325

**HESP SOLAR, LLC** 

## GRANITE KNOLLS PARK SOLAR PROJECT

2975 STONEY STREET MOHEGAN LAKE, NY 10547

Date Revised	Description
10/27/2021	REVISED PER CLIENT COMMENTS
11/09/2021	REVISED PER CLIENT COMMENTS
01/06/2022	REVISED PER CLIENT COMMENTS
03/01/2022	REVISED PER TOWN COMMENTS
04/08/2022	REVISED PER TOWN COMMENTS
08/26/2022	REVISED PER TOWN COMMENTS

NOT FOR CONSTRUCTION

Copyright © Bergmann Associates, Architects, Engineers, Landscape Architects & Surveyors, D.P.C

Project Manager	Discipline Lead
ECR	ECR
Designer	Reviewer
AG	MDP
Date Issued	Project Number
09/15/2021	14064,11

Sheet Name

**COVER** 

Drawing Number

C000

7/2022 9:21 AM

#### **SEQUENCE OF CONSTRUCTION:**

- PRE-CONSTRUCTION MEETING HELD TO INCLUDE PROJECT MANAGER, OPERATOR'S ENGINEER, CONTRACTOR, AND SUB-CONTRACTORS PRIOR TO LAND DISTURBING ACTIVITIES.
- 2. CONSTRUCT CONSTRUCTION ENTRANCE/EXIT AT LOCATIONS DESIGNATED ON PLANS.
- 3. INSTALL PERIMETER SILT FENCE.
- 4. HAVE A QUALIFIED PROFESSIONAL CONDUCT AN ASSESSMENT OF THE SITE PRIOR TO THE COMMENCEMENT OF CONSTRUCTION.
- 5. BEGIN CLEARING AND GRUBBING OPERATIONS. CLEARING AND GRUBBING SHALL BE DONE ONLY IN AREAS WHERE EARTHWORK WILL BE PERFORMED AND ONLY IN AREAS WHERE CONSTRUCTION IS PLANNED TO COMMENCE WITHIN 14 DAYS AFTER CLEARING AND GRUBBING.
- 6. CONSTRUCT GRAVEL ROAD TO BE USED DURING CONSTRUCTION
- 7. STRIP TOPSOIL AND STOCKPILE IN A LOCATION ACCEPTABLE TO CONSTRUCTION MANAGER. WHEN STOCKPILE IS COMPLETE, INSTALL PERIMETER SILT FENCE, SEED SURFACE WITH 100% PERENNIAL RYEGRASS MIXTURE AT A RATE OF 2-4 LBS. PER 1000 SF. APPLY 90-100 LBS PER 1000 SF OF MULCH.
- 8. COMMENCE EARTHWORK CUT AND FILLS. THE WORK SHALL BE PROGRESSED TO ALLOW A REASONABLE TRANSFER OF CUT AND FILL EARTH FOR ROUGH GRADING AND EARTH MOVING. THE CONTRACTOR WILL BE GIVEN SOME LATITUDE TO VARY FROM THE FOLLOWING SCHEDULE IN ORDER TO MEET THE FIELD CONDITIONS ENCOUNTERED. CONTRACTOR SHALL REVIEW VARIATIONS TO SWPPP WITH DESIGN ENGINEER AND QUALIFIED PROFESSIONAL PRIOR TO IMPLEMENTATION.
- 9. REMOVE GRAVEL DRIVEWAY USED DURING CONSTRUCTION AND CONSTRUCT THE PROPOSED PERVIOUS GRAVEL DRIVEWAY AFTER CONSTRUCTION ACTIVITIES SUCH AS THE INSTALLATION OF THE PANELS AND PERIMETER FENCE. THE SUB-GRADE MATERIAL WHERE THE DRIVEWAY IS TO BE INSTALLED SHALL BE DECOMPACTED PER NYSDEC'S "DEEP-RIPPING AND DECOMPACTION" MANUAL, DATED APRIL 2008. CONTRACTOR SHALL AVOID FREQUENT HEAVY TRAFFIC ON THE LIMITED USE PERVIOUS GRAVEL.
- 10. AS ROADWAY AND ACCESS DRIVES ARE BROUGHT TO GRADE, THEY WILL BE STABILIZED WITH CRUSHED STONE SUBBASE AT A DEPTH SPECIFIED ON PLANS TO PREVENT EROSION AS SOON AS PRACTICABLE.
- 11. STABILIZE ALL AREAS AS SOON AS PRACTICABLE, IDLE IN EXCESS OF 7 DAYS AND IN WHICH CONSTRUCTION WILL NOT RECOMMENCE WITHIN 14 DAYS.
- 12. INSTALL UTILITIES. TRENCH EXCAVATION/BACKFILL AREAS SHOULD BE STABILIZED PROGRESSIVELY AT THE END OF EACH WORKDAY WITH SEED AND STRAW MULCH AT A RATE OF 100% PERENNIAL RYE GRASS AT 2-4 LBS/1000 SF MULCHED AT 90-100 LBS/1000 SF.
- 13. STABILIZE ALL AREAS IDLE IN EXCESS OF 7 DAYS IN WHICH CONSTRUCTION WILL NOT RECOMMENCE WITHIN 14 DAYS.
- 14. REMOVE TEMPORARY CONSTRUCTION EXITS AND PERIMETER SILT FENCE ONCE SITE HAS ACHIEVED 80% UNIFORM STABILIZATION.

#### **GENERAL NOTES:**

- 1. THE UNDERGROUND STRUCTURES AND UTILITIES SHOWN ON THIS MAP HAVE BEEN PLOTTED FROM AVAILABLE SURVEYS AND RECORD MAPS, THEY ARE NOT CERTIFIED TO THE ACCURACY OF THEIR LOCATION AND/OR COMPLETENESS. IT IS THE CONTRACTOR'S RESPONSIBILITY TO VERIFY THE LOCATION AND EXTENT OF ALL UNDERGROUND STRUCTURES AND UTILITIES PRIOR TO ANY DIGGING OR CONSTRUCTION ACTIVITIES IN THEIR VICINITY. THE CONTRACTOR SHALL HAVE ALL EXISTING UTILITIES FIELD STAKED BEFORE STARTING WORK BY CALLING 1-800-962-7962.
- 2. THE CONTRACTOR SHALL PERFORM ALL WORK IN COMPLIANCE WITH TITLE 29 OF FEDERAL REGULATIONS, PART 1926, SAFETY AND HEALTH REGULATIONS FOR CONSTRUCTION (OSHA).
- 3. HIGHWAY DRAINAGE ALONG ALL ROADS AND PRIVATE DRIVES SHALL BE KEPT CLEAN OF MUD, DEBRIS ETC. AT ALL TIMES.
- 4. THE CONTRACTOR SHALL CONSULT THE DESIGN ENGINEER BEFORE DEVIATING FROM THESE PLANS.
- 5. IN ALL TRENCH EXCAVATIONS, CONTRACTOR MUST LAY THE TRENCH SIDE SLOPES BACK TO A SAFE SLOPE, USE A TRENCH SHIELD OR PROVIDE SHEETING AND BRACING.
- 6. IF SUSPICIOUS AND/OR HAZARDOUS MATERIAL IS ENCOUNTERED DURING DEMOLITION/CONSTRUCTION, ALL WORK SHALL STOP AND THE WESTCHESTER COUNTY DEPARTMENT OF HEALTH AND THE NEW YORK STATE DEPARTMENT OF ENVIRONMENTAL CONSERVATION SHALL BE NOTIFIED IMMEDIATELY. WORK SHALL NOT RESUME UNTIL THE DEVELOPER HAS OUTLINED APPROPRIATE ACTION FOR DEALING WITH THE WASTE MATERIAL AND THE DEVELOPMENT PLANS ARE MODIFIED AS MAY BE NECESSARY.
- 7. EXCAVATED WASTE MATERIAL REMOVED FROM THE SITE SHALL BE PLACED AT A LOCATION ACCEPTABLE TO THE NEW YORK STATE DEPARTMENT OF ENVIRONMENTAL CONSERVATION.
- 8. AREAS DISTURBED OR DAMAGED AS PART OF THIS PROJECTS CONSTRUCTION THAT ARE OUTSIDE OF THE PRIMARY WORK AREA SHALL BE RESTORED, AT THE CONTRACTORS EXPENSE, TO THE SATISFACTION OF THE OWNER'S REPRESENTATIVE.
- 9. UNLESS COVERED BY THE CONTRACT SPECIFICATIONS OR AS NOTED ON THE PLANS, ALL WORK SHALL CONFORM TO THE NEW YORK STATE DEPARTMENT OF TRANSPORTATION STANDARD SPECIFICATIONS DATED JANUARY 1, 2020 AND ANY SUBSEQUENT APPENDICES

#### WASTE/HAZARDOUS MATERIAL PRACTICES:

- 1. WHENEVER POSSIBLE COVERED TRASH CONTAINERS SHOULD BE USED.
- 2. DAILY SITE CLEANUP IS REQUIRED TO REDUCE DEBRIS AND POLLUTANTS IN THE ENVIRONMENT.
- 3. CONTRACTOR SHALL PROVIDE A SAFE STORAGE SPACE FOR ALL PAINTS, STAINS AND SOLVENTS INSIDE A COVERED STORAGE AREA.
- 4. ALL FUELS, OILS, AND GREASE MUST BE KEPT IN CONTAINERS AT ALL TIMES.

#### EROSION & SEDIMENT CONTROL NOTES

- 1. INSTALL EROSION CONTROL MEASURES AS INDICATED ON THE PLAN PRIOR TO THE START OF ANY EXCAVATION WORK. EROSION CONTROL MEASURES WILL BE IMPLEMENTED IN ACCORDANCE WITH THE NEW YORK STATE GUIDELINES FOR URBAN EROSION SEDIMENT CONTROL MANUAL, NEW YORK STATE DEPARTMENT OF ENVIRONMENTAL CONSERVATION, AND THE GOVERNING MUNICIPAL REQUIREMENTS.
- 2. REMOVE AND STOCKPILE TOPSOIL AS DIRECTED BY THE CONSTRUCTION MANAGER REPLACE TOPSOIL TO A MINIMUM 4" DEPTH WITH TOPSOIL OR AMENDED SOIL. ALL DISTURBED AREAS TO BE SEEDED TO PROMOTE VEGETATION AS SOON AS PRACTICABLE.
- 3. IF THE SEASONS PROHIBITS TEMPORARY SEEDING, THE DISTURBED AREAS WILL BE MULCHED WITH STRAW HAY OR EQUIVALENT AND ANCHORED IN ACCORDANCE WITH THE "STANDARDS", NETTING OR LIQUID MULCH BINDER.
- 4. CONTRACTOR SHALL BE RESPONSIBLE FOR THE MAINTENANCE AND REMOVAL OF TEMPORARY SEDIMENTATION CONTROLS. EROSION CONTROL MEASURES SHALL NOT BE REMOVED BEFORE 80% UNIFORM VEGETATIVE COVER HAS BEEN ACHIEVED.
- 5. ALL EROSION CONTROL MEASURES ARE TO BE REPLACED WHENEVER THEY BECOME CLOGGED OR INOPERABLE AND SHALL BE REPLACED AT A MINIMUM OF EVERY 3 MONTHS.
- 6. THE CONTRACTOR SHALL BE RESPONSIBLE FOR RESTORATION OF TOPSOIL OR AMENDED TO ALL DISTURBED AREAS. IT IS THE CONTRACTOR'S RESPONSIBILITY TO MAINTAIN EROSION CONTROL MEASURES AT ALL TIMES.
- 7. THE CONTRACTOR SHALL DESIGNATE A MEMBER OF HIS/HER FIRM TO BE RESPONSIBLE TO MONITOR EROSION CONTROL, EROSION CONTROL STRUCTURES, TREE PROTECTION AND PRESERVATION THROUGHOUT CONSTRUCTION.
- 8. ALL DISTURBED AREAS SHALL BE FINISH GRADED TO PROMOTE VEGETATION ON ALL EXPOSED AREAS AS SOON AS PRACTICABLE. STABILIZATION PRACTICES (TEMPORARY/PERMANENT SEEDING, MULCHING, GEOTEXTILES, ETC.) MUST BE IMPLEMENTED WITHIN SEVEN (7) DAYS WHERE CONSTRUCTION ACTIVITIES HAVE TEMPORARILY OR PERMANENTLY CEASED, AND NOT EXPECTED TO RESUME WITHIN FOURTEEN (14) DAYS.
- 9. PAVED ROADWAYS MUST BE KEPT CLEAN AT ALL TIMES. ALL CONSTRUCTION DEBRIS AND SEDIMENT SPOILS, DROPPED, WASHED OR TRACKED ONTO PUBLIC RIGHT-OF-WAYS MUST BE REMOVED IMMEDIATELY.
- 10. DUST SHALL BE CONTROLLED BY WATERING.
- 11. ADJOINING PROPERTY SHALL BE PROTECTED FROM EXCAVATION AND FILLING OPERATIONS ON THE PROPOSED SITE.
- 12. SLOPE TRACKING SHALL BE IMPLEMENTED ON ALL SLOPE 1 ON 3 OR GREATER AT THE END OF EACH WORK DAY AND PRIOR TO FINAL SLOPE GRADING AND STABILIZATION.

#### STORM WATER POLLUTION PREVENTION PLAN NOTES:

- THE CONTRACTOR SHALL PROVIDE A QUALIFIED INSPECTOR TO INSPECT THE PROJECT AT THE END OF EACH WORK WEEK AND PROVIDE A REPORT AT LEAST ONCE PER WEEK.
- 2. EROSION CONTROL MEASURES WILL BE IMPLEMENTED IN ACCORDANCE WITH THE NEW YORK STATE GUIDELINES FOR URBAN EROSION SEDIMENT CONTROL MANUAL, WESTCHESTER COUNTY DEPARTMENT OF HEALTH, AND THE TOWN OF YORKTOWN REQUIREMENTS.
- 3. THE CONTRACTOR SHALL BE RESPONSIBLE FOR MAINTAINING THE BEST MANAGEMENT PRACTICES (BMP'S) UNTIL GROUND COVER IS ESTABLISHED.
- 4. REMOVE AND STOCKPILE TOPSOIL AS DIRECTED BY THE CONSTRUCTION MANAGER. REPLACE TOPSOIL TO A MINIMUM 4" DEPTH. ALL DISTURBED AREAS TO BE HYDROSEEDED AS DIRECTED BY THE CONSTRUCTION MANAGER TO PROMOTE VEGETATION AS SOON AS PRACTICABLE.
- 5. IF THE SEASONS PROHIBITS TEMPORARY SEEDING, THE DISTURBED AREAS WILL BE MULCHED WITH STRAW HAY OR EQUIVALENT AND ANCHORED IN ACCORDANCE WITH THE "STANDARDS", NETTING OR LIQUID MULCH BINDER.
- 6. CONTRACTOR SHALL BE RESPONSIBLE FOR THE MAINTENANCE AND REMOVAL OF TEMPORARY SEDIMENTATION CONTROLS. EROSION CONTROL MEASURES SHALL NOT BE REMOVED BEFORE 80% UNIFORM VEGETATION HAS BEEN ACHIEVED.
- 7. ALL EROSION CONTROL MEASURES ARE TO BE REPLACED WHENEVER THEY BECOME CLOGGED OR INOPERABLE AND SHALL BE REPLACED WHEN THEY HAVE REACHED THE DESIGN LIFE INDICATED IN THE NYS GUIDELINES FOR URBAN EROSION SEDIMENT CONTROL DESIGN MANUAL OR EVERY THREE MONTHS.
- 8. THE CONTRACTOR SHALL BE RESPONSIBLE FOR RESTORATION OF TOPSOIL TO ALL DISTURBED AREAS. IT IS THE CONTRACTOR'S RESPONSIBILITY TO MAINTAIN EROSION CONTROL MEASURES AT ALL TIMES.
- 9. THE CONTRACTOR SHALL DESIGNATE A MEMBER OF HIS/HER FIRM TO BE RESPONSIBLE TO MONITOR EROSION CONTROL AND EROSION CONTROL STRUCTURES THROUGHOUT CONSTRUCTION.
- 10. ALL DISTURBED AREAS SHALL BE FINISH GRADED TO PROMOTE VEGETATION ON ALL EXPOSED AREAS AS SOON AS PRACTICABLE. STABILIZATION PRACTICES (TEMPORARY/PERMANENT SEEDING, MULCHING, GEOTEXTILES, ETC.) MUST BE IMPLEMENTED WITHIN SEVEN (7) DAYS WHERE CONSTRUCTION ACTIVITIES HAVE TEMPORARILY OR PERMANENTLY CEASED, AND NOT EXPECTED TO RESUME WITHIN FOURTEEN (14) DAYS.
- 11. PAVED ROADWAYS MUST BE KEPT CLEAN AT ALL TIMES. ALL CONSTRUCTION DEBRIS AND SEDIMENT SPOILS, DROPPED, WASHED OR TRACKED ONTO PUBLIC RIGHT-OF-WAYS MUST BE REMOVED IMMEDIATELY.
- 12. DUST SHALL BE CONTROLLED BY WATERING.
- 13. ADJOINING PROPERTIES SHALL BE PROTECTED FROM EXCAVATION AND FILLING OPERATIONS ON THE PROPOSED SITE.
- 14. EROSION CONTROL MEASURES SHOULD BE RELOCATED INWARD AS PERIMETER SLOPE CONSTRUCTION PROGRESSES AND RECONSTRUCTED TO THE NYS STANDARDS & SPECIFICATION AT THE END OF EACH DAY.
- 15. PERIMETER AREAS SHALL BE TEMPORARILY STABILIZED WITH SEED AND MULCH PROGRESSIVELY AT MINIMUM AT THE END OF EACH WEEK WITH 100% PERENNIAL RYEGRASS MIX AT A RATE OF 2-4 LBS PER 1000 SF AND MULCH 90-100 LBS PER 1000 SF OF WEED FREE STRAW.
- 16. SLOPE TRACKING SHALL BE IMPLEMENTED ON ALL SLOPE 1 ON 3 OR GREATER AT THE END OF EACH WORK DAY AND PRIOR TO FINAL SLOPE GRADING AND STABILIZATION.

#### SITE STABILIZATION:

- 1. WHEN FINAL GRADE IS ACHIEVED DURING NON-GERMINATING MONTHS, THE AREA SHOULD BE MULCHED UNTIL THE BEGINNING OF THE NEXT PLANTING SEASON.
- 2. MULCHES SHOULD BE APPLIED AT THE RATES SHOWN IN THE MULCH APPLICATION RATES TABLE. VERY LITTLE BARE GROUND SHOULD BE VISIBLE THROUGH THE MULCH.
- 3. STRAW AND HAY MULCH SHOULD BE ANCHORED OR TACKIFIED IMMEDIATELY AFTER APPLICATION TO PREVENT BEING WINDBLOWN. A TRACTOR-DRAWN IMPLEMENTS MAY BE USED TO "CRIMP" THE STRAW OR HAY INTO THE SOIL ABOUT 3 INCHES. THIS METHOD SHOULD BE LIMITED TO SLOPES NO STEEPER THAN 3H:1V. THE MACHINERY SHOULD BE OPERATED ALONG THE CONTOUR. NOTE: CRIMPING OF HAY OR STRAW BY RUNNING OVER IT WITH TRACKED MACHINERY IS NOT RECOMMENDED.
- 4. BEFORE SEEDING IS APPLIED THE CONTRACTOR SHALL SPREAD SOIL TO PREVENT PONDING AND CONFIRM THAT SOIL WILL SUSTAIN THE SEED GERMINATION AND ESTABLISHMENT OF VEGETATION.
- 5. GRADED AREAS SHOULD BE SCARIFIED OR OTHERWISE LOOSENED TO A DEPTH OF 3 TO 5 INCHES TO PERMIT BONDING OF THE TOPSOIL TO THE SURFACE AREAS AND TO PROVIDE A ROUGHENED SURFACE TO PREVENT TOPSOIL FROM SLIDING DOWN SLOPE. COMPACTED SOILS SHOULD BE SCARIFIED TO A DEPTH OF 6 TO 12 INCHES, ALONG CONTOUR WHEREVER POSSIBLE, PRIOR TO SEEDING.
- 6. TOPSOIL OR AMENDED SOIL SHOULD BE UNIFORMLY DISTRIBUTED ACROSS THE DISTURBED AREA TO A MINIMUM DEPTH OF 6 INCHES. SPREADING SHOULD BE DONE IN SUCH A MANNER THAT SODDING OR SEEDING CAN PROCEED WITH A MINIMUM OF ADDITIONAL PREPARATION OR TILLAGE. IRREGULARITIES IN THE SURFACE RESULTING FROM TOPSOIL PLACEMENT SHOULD BE CORRECTED IN ORDER TO PREVENT FORMATION OF DEPRESSIONS.
- 7. TOPSOIL SHOULD NOT BE PLACED WHILE THE TOPSOIL OR SUBSOIL IS IN A FROZEN OR MUDDY CONDITION, WHEN THE SUBSOIL IS EXCESSIVELY WET, OR IN A CONDITION THAT MAY OTHERWISE BE DETRIMENTAL TO PROPER GRADING AND SEEDBED PREPARATION.
- 8. WHEN USED AS A MULCH REPLACEMENT, THE APPLICATION RATE (THICKNESS) OF THE COMPOST SHOULD BE ½" TO ¾". COMPOST SHOULD BE PLACED EVENLY AND SHOULD PROVIDE 100% SOIL COVERAGE. NO SOIL SHOULD BE VISIBLE.
- 9. POLYMERIC AND GUM TACKIFIERS MIXED AND APPLIED ACCORDING TO MANUFACTURER'S RECOMMENDATIONS MAY BE USED TO TACK MULCH. AVOID APPLICATION DURING RAIN AND ON WINDY DAYS. A 24-HOUR CURING PERIOD AND A SOIL TEMPERATURE HIGHER THAN 45° F ARE TYPICALLY REQUIRED. APPLICATION SHOULD GENERALLY BE HEAVIEST AT EDGES OF SEEDED AREAS AND AT CRESTS OF RIDGES AND BANKS TO PREVENT LOSS BY WIND. THE REMAINDER OF THE AREA SHOULD HAVE BINDER APPLIED UNIFORMLY. BINDERS MAY BE APPLIED AFTER MULCH IS SPREAD OR SPRAYED INTO THE MULCH AS IT IS BEING BLOWN ONTO THE SOIL. APPLYING STRAW AND BINDER TOGETHER IS GENERALLY MORE EFFECTIVE.
- 10. SYNTHETIC BINDERS, OR CHEMICAL BINDERS, MAY BE USED AS RECOMMENDED BY THE MANUFACTURER TO ANCHOR MULCH PROVIDED SUFFICIENT DOCUMENTATION IS PROVIDED TO SHOW THEY ARE NON-TOXIC TO NATIVE PLANT AND ANIMAL SPECIES.
- 11. MULCH ON SLOPES OF 8% OR STEEPER SHOULD BE HELD IN PLACE WITH NETTING. LIGHTWEIGHT PLASTIC, FIBER, OR PAPER NETS MAY BE STAPLED OVER THE MULCH ACCORDING TO MANUFACTURER'S RECOMMENDATIONS.
- 12. SHREDDED PAPER HYDROMULCH SHOULD NOT BE USED ON SLOPES STEEPER THAN 5%. WOOD FIBER HYDROMULCH MAY BE APPLIED ON STEEPER SLOPES PROVIDED A TACKIFIER IS USED. THE APPLICATION RATE FOR ANY HYDROMULCH SHOULD BE 2,000 LB/ACRE AT A MINIMUM.
- 13. LIME, FERTILIZER, SEED, AND MULCH DISTURBED AREAS PER THE EROSION AND SEDIMENT CONTROL PLANS. IN AREAS OF STEEP SLOPES OR OBVIOUS AREAS WHERE POTENTIAL EROSION MAY OCCUR, AN EROSION CONTROL MAT OR FLEXIBLE GROWTH MEDIUM (FGM) SHALL BE USED. FGM SHALL BE APPLIED PER MANUFACTURER SPECIFICATIONS.
- 14. ONCE A SECTION OF THE ALIGNMENT HAS BEEN STABILIZED, NO CONSTRUCTION TRAFFIC SHALL OCCUR TO REMOVE ANY BMPS UNTIL THE SECTION HAS ACHIEVED 80% PERENNIAL VEGETATIVE COVER. AN AREA SHALL BE CONSIDERED TO HAVE ACHIEVED FINAL STABILIZATION WHEN IT HAS A MINIMUM 80% PERENNIAL VEGETATIVE COVER OR OTHER PERMANENT NONVEGETATIVE COVER WITH A DENSITY SUFFICIENT TO RESIST ACCELERATED EROSION AND SUBSURFACE CHARACTERISTICS SUFFICIENT TO RESIST SLIDING OR OTHER MOVEMENTS.



2 Winners Circle, Suite 102 Albany, NY 12205 www.bergmannpc.com office: 518.862.0325

**HESP SOLAR, LLC** 

## GRANITE KNOLLS PARK SOLAR PROJECT

2975 STONEY STREET MOHEGAN LAKE, NY 10547

Date Revised	Description
10/27/2021	REVISED PER CLIENT COMMENTS
11/09/2021	REVISED PER CLIENT COMMENTS
01/06/2022	REVISED PER CLIENT COMMENTS
03/01/2022	REVISED PER TOWN COMMENTS
04/08/2022	REVISED PER TOWN COMMENTS
08/26/2022	REVISED PER TOWN COMMENTS

NOT FOR CONSTRUCTION

Copyright © Bergmann Associates, Architects, Engineers, Landscape Architects & Surveyors, D.P.C

Project Manager

ECR

ECR

Designer

AG

Date Issued

Project Number

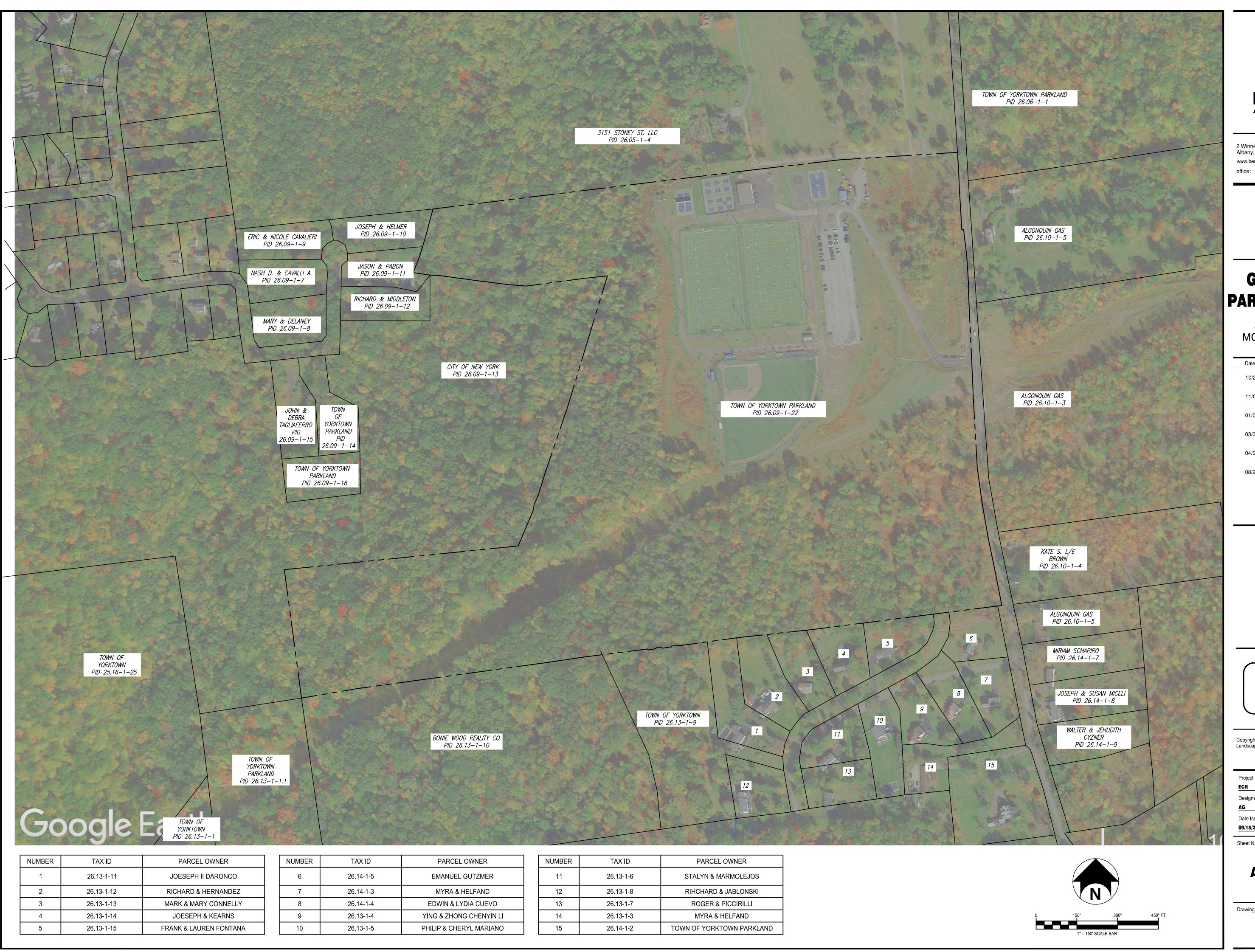
15111.00

Sheet Name

**GENERAL NOTES** 

Drawing Number

C001





2 Winners Circle, Suite 102 www.bergmannpc.com office: 518.862.0325

**HESP SOLAR, LLC** 

### **GRANITE KNOLLS** PARK SOLAR PROJECT

2975 STONEY STREET MOHEGAN LAKE, NY 10547

Date Revised	Description
10/27/2021	REVISED PER CLIENT COMMENTS
11/09/2021	REVISED PER CLIENT COMMENTS
01/06/2022	REVISED PER CLIENT COMMENTS
03/01/2022	REVISED PER TOWN COMMENTS
04/08/2022	REVISED PER TOWN COMMENTS
08/26/2022	REVISED PER TOWN COMMENTS

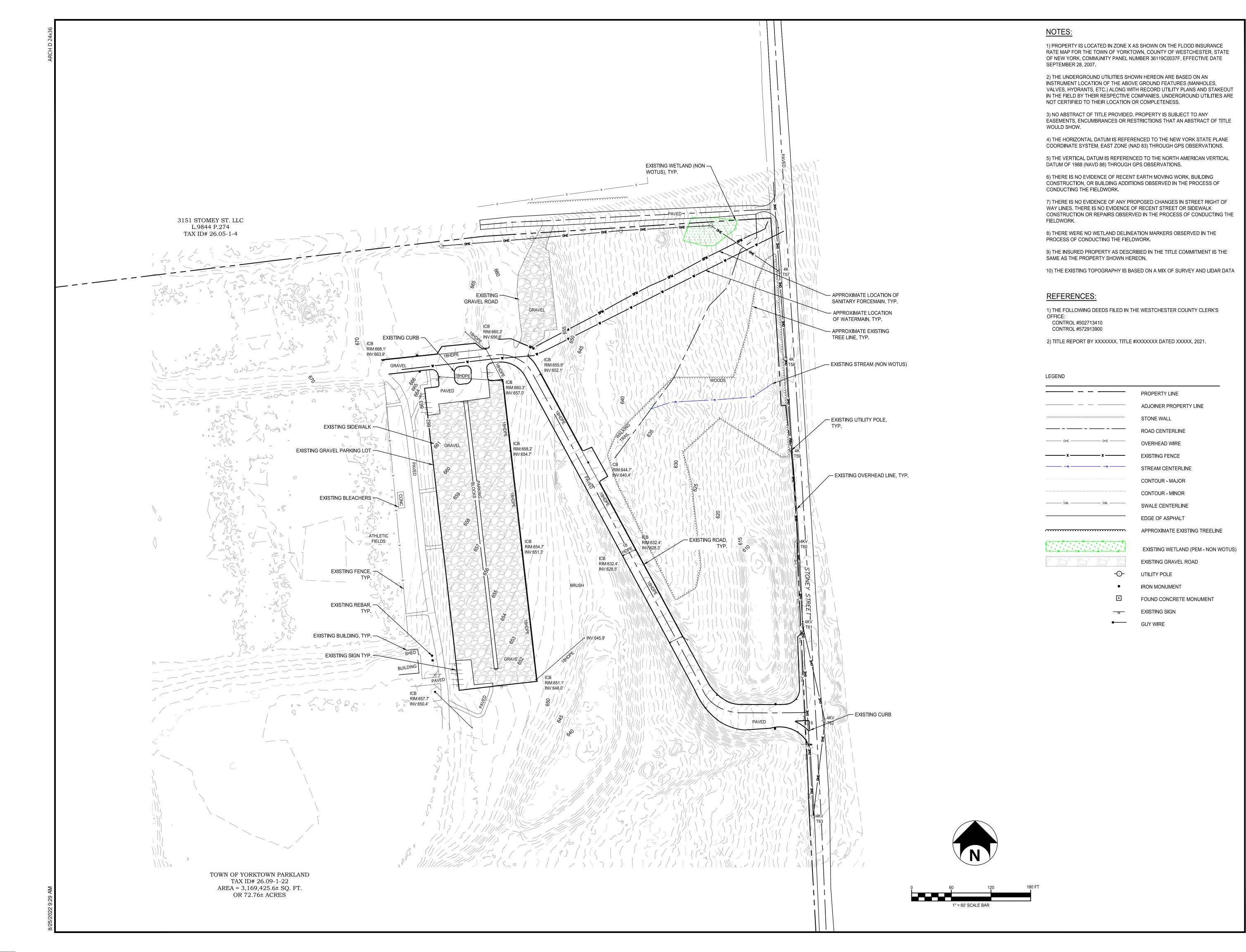
NOT FOR CONSTRUCTION

Copyright © Bergmann Associates, Architects, Engineers, Landscape Architects & Surveyors, D.P.C

Project Manager	Discipline Lead
ECR	ECR
Designer	Reviewer
AG	MDP
Date Issued	Project Number
09/15/2021	15111,00

Sheet Name

**AREA PARCEL PLAN** 





**HESP SOLAR, LLC** 

# GRANITE KNOLLS PARK SOLAR PROJECT

2975 STONEY STREET MOHEGAN LAKE, NY 10547

Date Revised	Description	
10/27/2021	REVISED PER CLIENT COMMENTS	
11/09/2021	REVISED PER CLIENT COMMENTS	
01/06/2022	REVISED PER CLIENT COMMENTS	
03/01/2022	REVISED PER TOWN COMMENTS	
04/08/2022	REVISED PER TOWN COMMENTS	
08/26/2022	REVISED PER TOWN COMMENTS	

NOT FOR CONSTRUCTION

Copyright © Bergmann Associates, Architects, Engineers, Landscape Architects & Surveyors, D.P.C

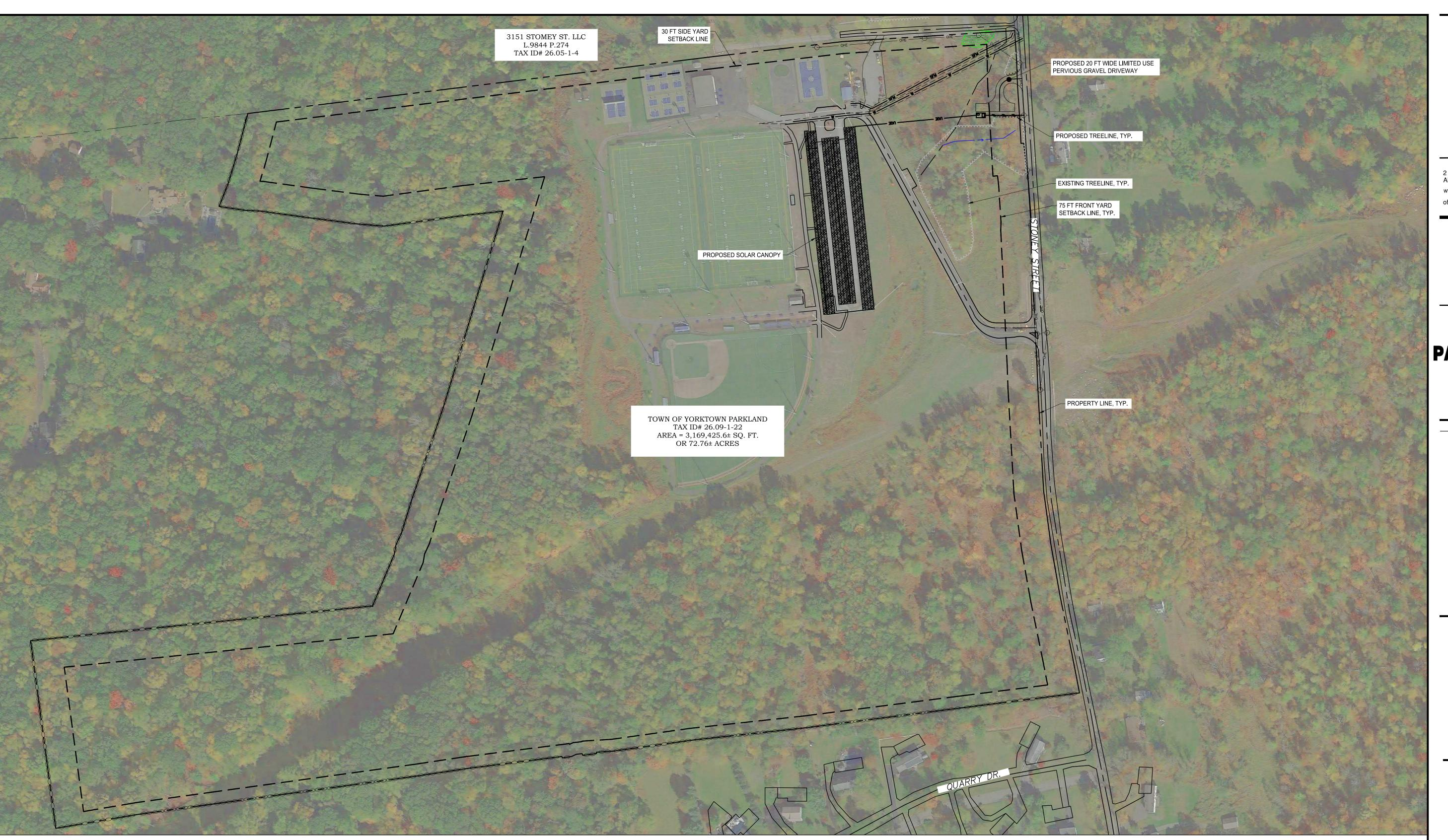
Project Manager	Discipline Lead	
ECR	ECR	
Designer	Reviewer	
AG	MDP	
Date Issued	Project Number	
09/15/2021	15111,00	

Sheet Name

### **EXISTING CONDITIONS**

Drowing Num

C003





**HESP SOLAR, LLC** 

# GRANITE KNOLLS PARK SOLAR PROJECT

2975 STONEY STREET MOHEGAN LAKE, NY 10547

Date Revised	Description
10/27/2021	REVISED PER CLIENT COMMENTS
11/09/2021	REVISED PER CLIENT COMMENTS
01/06/2022	REVISED PER CLIENT COMMENTS
03/01/2022	REVISED PER TOWN COMMENTS
04/08/2022	REVISED PER TOWN COMMENTS
08/26/2022	REVISED PER TOWN COMMENTS

NOT FOR CONSTRUCTION

Copyright © Bergmann Associates, Architects, Engineers, Landscape Architects & Surveyors, D.P.C

Project Manager	Discipline Lead
ECR	ECR
Designer	Reviewer
AG	MDP
Date Issued	Project Number
09/15/2021	15111.00

Sheet Name

OVERALL SITE PLAN

Drawing Number

C004

<u>NOT</u> 1

REQUIRED ZONING STANDARDS REFLECT THE MOST STRICT RESIDENTIAL ZONING REQUIREMENTS OF THE TOWN OF YORKTOWN PER SECTION 300 ATTACHMENT 1 APPENDIX A RESIDENCE ZONE STANDARDS.

SITE PLAN DATA TABLE

REQUIRED

30 FT

OWNER(S) OF RECORD: TOWN OF YORKTOWN PARKLAND

PROPOSED

,169,425± SF / 72.76± ACRES

1,675 ± FT

215± FT

402± FT

638± FT

SITE IS LOCATED IN THE "R1-160" ONE-FAMILY RESIDENTIAL

PROPOSED USE: SOLAR ENERGY SYSTEM

400 RELLA BOULEVARD, SUITE 160

2 WINNERS CIRCLE, SUITE 102

TOWN OF YORKTOWN, COUNTY OF WESTCHESTER

PARCEL 26.09-1-22

HESP SOLAR, LLC

SUFFERN, NY, 10901 INFO@HESPSOLAR.COM

PLANS PREPARED BY:

ALBANY, NY 12205

MINIMUM LOT WIDTH

MIN. SIDE YARD SETBACK

MIN. FRONT YARD SETBACK

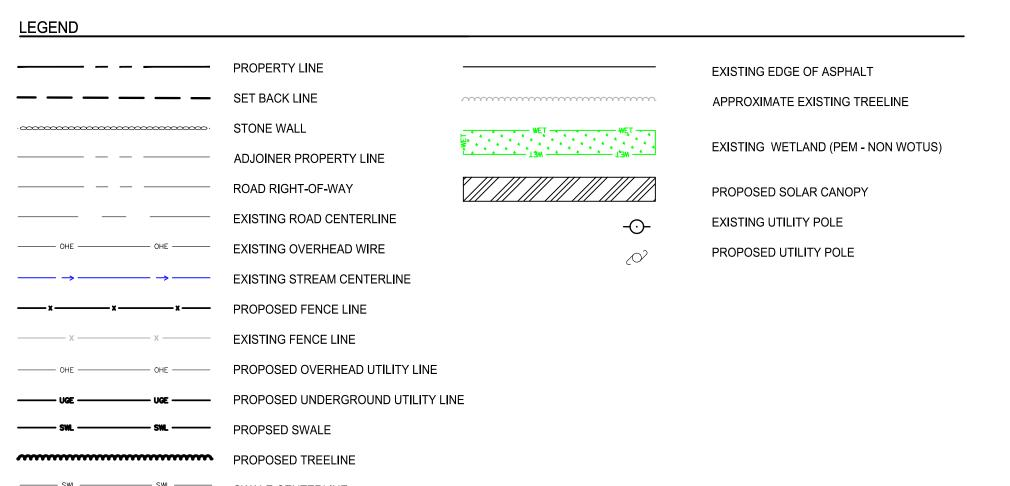
MIN. REAR YARD SETBACK

(518) 862-0325

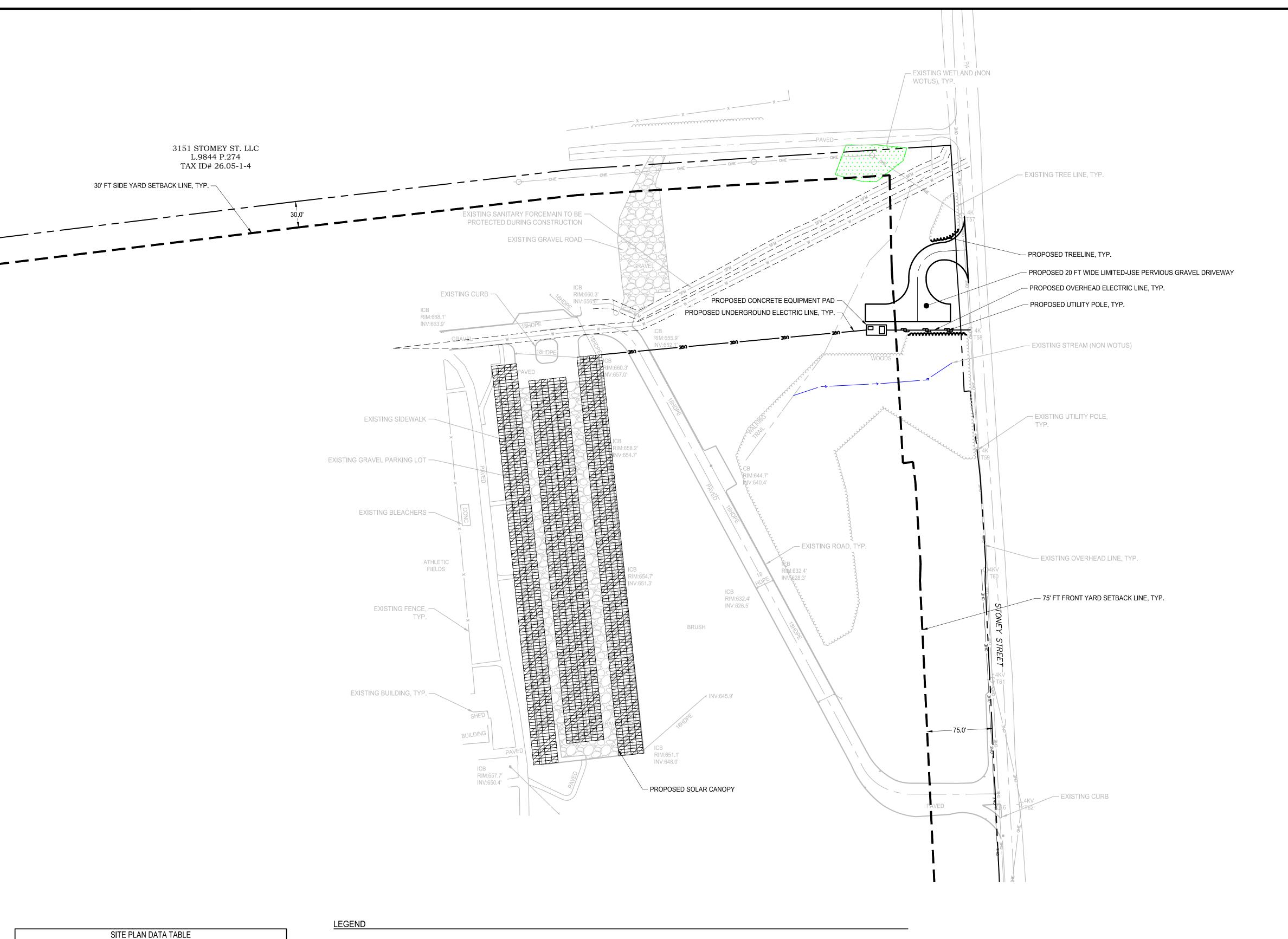
DESCRIPTION

APPLICANT:

STATE OF NEW YORK



EXISTING BUILDING



LEGEND		
		PROPERTY LINE
		SET BACK LINE
.00000000000000000000000000000000000000	000000000000000000000000000000000000000	STONE WALL
		ADJOINER PROPERTY LIN
		ROAD RIGHT-OF-WAY
		EXISTING ROAD CENTERI
OIE	OHE	EXISTING OVERHEAD WIF
<b></b> →	→	EXISTING STREAM CENTE
xx-	x	PROPOSED FENCE LINE
x	x	EXISTING FENCE LINE
OHE	———— OHE ————	PROPOSED OVERHEAD U
UGE	UGE	PROPOSED UNDERGROU
SWL	SWL	PROPSED SWALE

PROPOSED TREELINE

SWALE CENTERLINE

EXISTING BUILDING

HESP SOLAR, LLC TOWN OF YORKTOWN PARKLAND 400 RELLA BOULEVARD, SUITE 160 SUFFERN, NY, 10901 INFO@HESPSOLAR.COM PLANS PREPARED BY: 2 WINNERS CIRCLE, SUITE 102 ALBANY, NY 12205 (518) 862-0325 REQUIRED PROPOSED

OWNER(S) OF RECORD:

DESCRIPTION 169,425± SF / 72.76± ACRES MINIMUM LOT WIDTH 1,675 ± FT MIN. SIDE YARD SETBACK 30 FT 215± FT MIN. FRONT YARD SETBACK 75 FT 402± FT MIN. REAR YARD SETBACK 638± FT

REQUIRED ZONING STANDARDS REFLECT THE MOST STRICT RESIDENTIAL ZONING REQUIREMENTS OF THE TOWN OF YORKTOWN PER SECTION 300 ATTACHMENT 1 APPENDIX A RESIDENCE ZONE STANDARDS.

SITE IS LOCATED IN THE "R1-160" ONE-FAMILY RESIDENTIAL

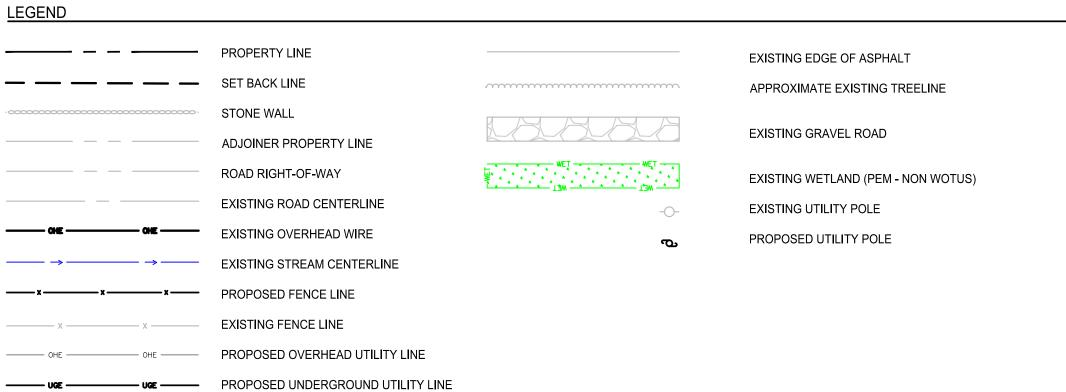
TOWN OF YORKTOWN, COUNTY OF WESTCHESTER

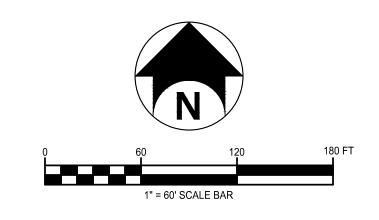
PROPOSED USE: SOLAR ENERGY SYSTEM

PARCEL 26.09-1-22

APPLICANT:

STATE OF NEW YORK







2 Winners Circle, Suite 102 www.bergmannpc.com office: 518.862.0325

**HESP SOLAR, LLC** 

### **GRANITE KNOLLS** PARK SOLAR PROJECT

2975 STONEY STREET MOHEGAN LAKE, NY 10547

Date Revised	Description
10/27/2021	REVISED PER CLIENT COMMENTS
11/09/2021	REVISED PER CLIENT COMMENTS
01/06/2022	REVISED PER CLIENT COMMENTS
03/01/2022	REVISED PER TOWN COMMENTS
04/08/2022	REVISED PER TOWN COMMENTS
08/26/2022	REVISED PER TOWN COMMENTS

NOT FOR CONSTRUCTION

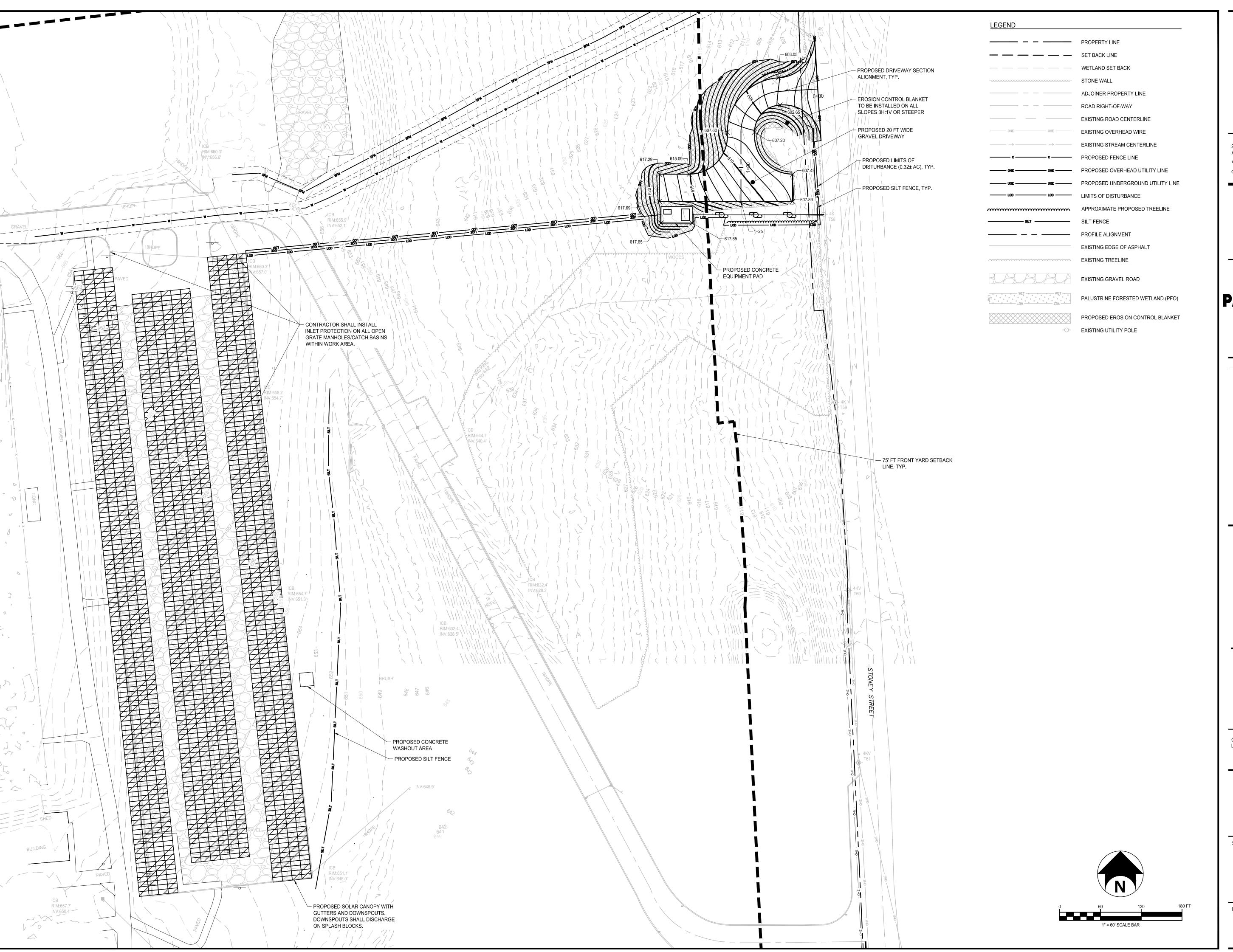
Copyright © Bergmann Associates, Architects, Engineers, Landscape Architects & Surveyors, D.P.C

Project Manager	Discipline Lead		
ECR	ECR		
Designer	Reviewer		
AG	MDP		
Date Issued	Project Number		
09/15/2021	15111.00		

Sheet Name

SITE PLAN

Drawing Number





**HESP SOLAR, LLC** 

# GRANITE KNOLLS PARK SOLAR PROJECT

2975 STONEY STREET MOHEGAN LAKE, NY 10547

Date Revised	Description
10/27/2021	REVISED PER CLIENT COMMENTS
11/09/2021	REVISED PER CLIENT COMMENTS
01/06/2022	REVISED PER CLIENT COMMENTS
03/01/2022	REVISED PER TOWN COMMENTS
04/08/2022	REVISED PER TOWN COMMENTS
08/26/2022	REVISED PER TOWN COMMENTS

NOT FOR CONSTRUCTION

Copyright © Bergmann Associates, Architects, Engineers, Landscape Architects & Surveyors, D.P.C

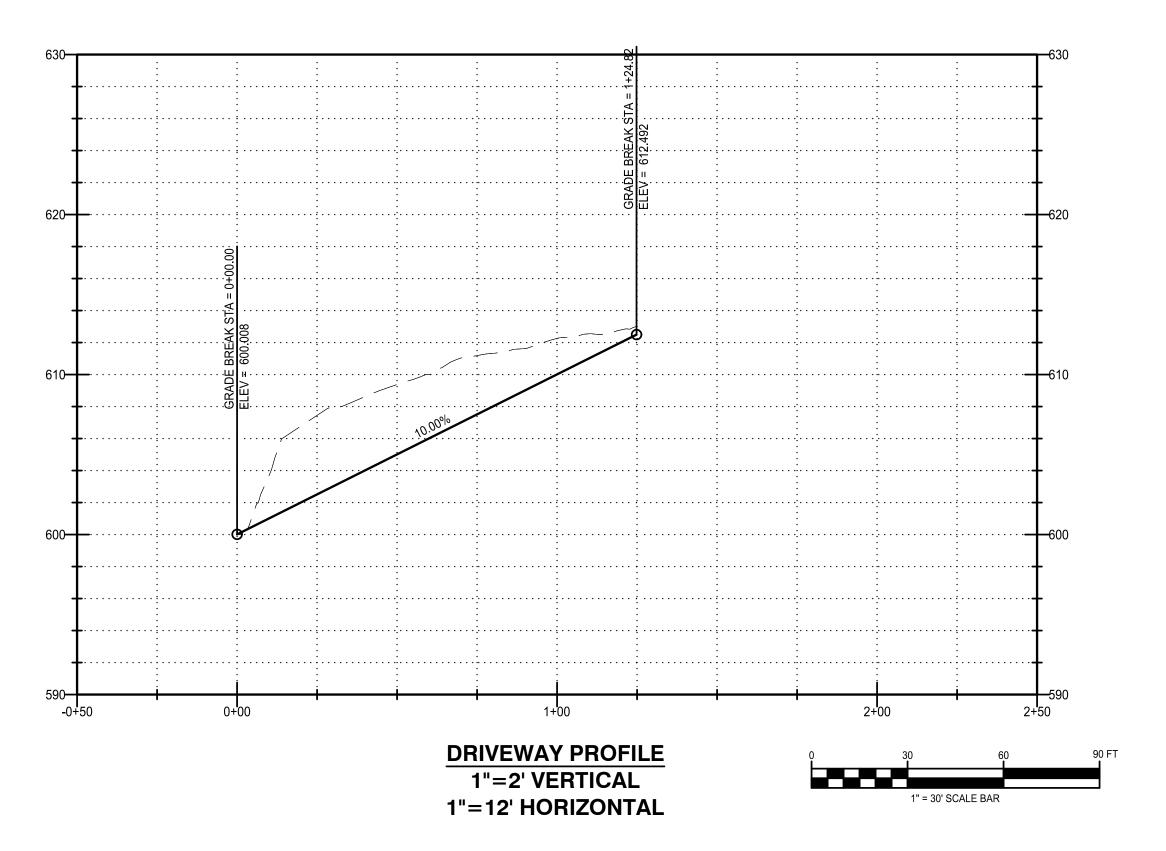
Project Manager	Discipline Lead	
ECR	ECR	
Designer	Reviewer	
AG	ECR	
Date Issued	Project Number	
09/15/2021	15111.00	

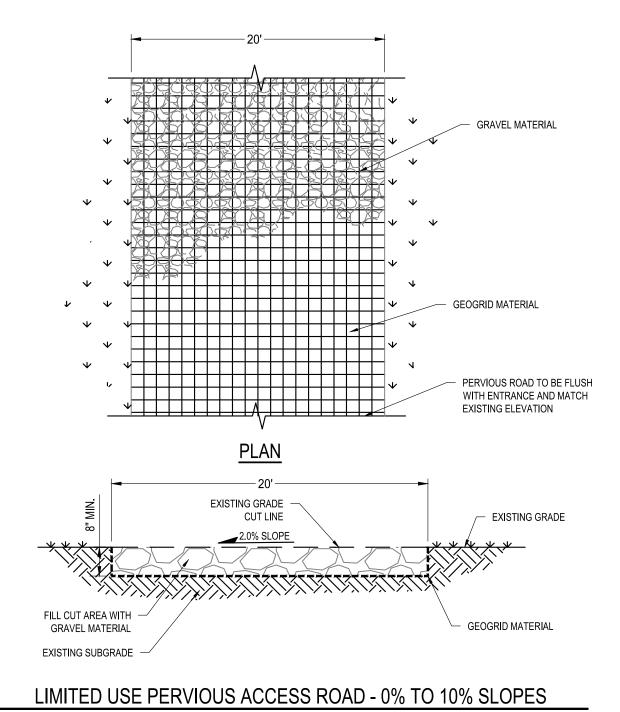
Sheet Name

**GRADING PLAN** 

Drawing Numbe

**C006** 





#### GEOGRID MATERIAL NOTES:

WOVEN GEOTEXTILE MATERIAL NOTES:

OR GEOTECHNICAL DATA.

- THE GEOGRID, OR COMPARABLE PRODUCT, IS INTENDED FOR USE IN ALL CONDITIONS, IN ORDER TO ASSIST IN MATERIAL SEPARATION FROM NATIVE SOILS AND PRESERVE ACCESS LOADS.
- 2. GRAVEL FILL MATERIAL SHALL CONSIST OF 1-4" CLEAN, DURABLE, SHARP ANGLED CRUSHED STONE OF UNIFORM QUALITY, MEETING THE SPECIFICATION OF NYSDOT 703-02, SIZE DESIGNATION 3-5 OF TABLE 703-4. STONE MAY BE PLACED IN FRONT OF AND SPREAD WITH A TRACKED VEHICLE. GRAVEL SHALL NOT BE COMPACTED.
- NOT BE COMPACTED.

  3. GEOGRID SHALL BE MIRAFI BXG110 OR APPROVED EQUAL. GEOGRID SHALL BE DESIGNED BASED ON EXISTING SOIL CONDITIONS AND PROPOSED HAUL ROAD
- SLOPES.
  4. IF MORE THAN ONE ROLL WIDTH IS REQUIRED, ROLLS SHOULD OVERLAP A
- MINIMUM OF SIX INCHES.
  5. REFER TO MANUFACTURER'S SPECIFICATION FOR PROPER TYING AND
- CONNECTIONS.
  6. LIMITED USE PERVIOUS ACCESS ROAD SHALL BE DRESSED AS REQUIRED WITH
- ONLY 1-4" CRUSHED STONE MEETING NYSDOT 703-02 SPECIFICATIONS.

BASIS OF DESIGN: TENCATE MIRAFI BXG110 GEOGRIDS; 365 SOUTH HOLLAND DRIVE, PENDERGRASS, GA; 800-685-9990 OR 706-693-2226; WWW.MIRAFI.COM

- SPECIFIED GEOTEXTILE WILL ONLY BE UTILIZED IN PLACID SOILS. PLACID SOILS
  CONSIST OF POORLY DRAINED SOILS COMPOSED OF FINELY TEXTURED
  PARTICLES AND ARE PRONE TO RUTTING. PLACID SOILS ARE TYPICALLY
  PRESENT IN LOW-LYING AREAS WITH HYDROLOGIC SOILS GROUP (HSG) OF C
  OR D OR AS SPECIFIED FROM AN ENVIRONMENTAL SCIENTIST, SOIL SCIENTIST
- THE CONCERN OF POTENTIAL REDUCTION OF NATIVE INFILTRATION RATES DIE TO THE GEOTEXTILE MATERIAL WOULD NOT BE A SIGNIFICANT CONCERN IN POORLY DRAINED SOILS WHERE SEGREGATION OF PERVIOUS STONE AND NATIVE MATERIALS IS CRUCIAL FOR LONG TERM OPERATION AND MAINTENANCE.

BASIS OF DESIGN: TENCATE MIRAFI RSI-SERIES WOVEN GEOSYNTHETICS; 365 SOUTH HOLLAND DRIVE, PENDERGRASS, GA; 800-685-9990 OR 706-693-2226; WWW.MIRAFI.COM

#### GENERAL NOTES:

- USE OF THIS DETAIL/CRITERION IS LIMITED TO ACCESS ROADS USED ON AN OCCASIONAL BASIS ONLY (I.E. PROVIDE ACCESS FOR MOWING, EQUIPMENT REPAIR OR MAINTENANCE)
- LIMITED USE PERVIOUS ACCESS ROAD IS LIMITED TO LOW IMPACT IRREGULAR MAINTENANCE
  ACCESS ASSOCIATED WITH RENEWABLE ENERGY PROJECTS IN NEW YORK STATE.
   REMOVE STUMPS. ROCKS AND DEBRIS AS NECESSARY, FILL VOIDS TO MATCH EXISTING NATIVE
- SOILS AND COMPACTION LEVEL.

  4. REMOVED TOPSOIL MAY BE SPREAD IN ADJACENT AREAS AS DIRECTED BY THE PROJECT
- ENGINEER, COMPACT TO THE DEGREE OF THE NATIVE IN SITU SOIL. DO NOT PLACE IN AN AREA THAT IMPEDES STORM WATER DRAINAGE.
- GRADE ROADWAY, WHERE NECESSARY, TO NATIVE SOILS AND DESIRED ELEVATION. MINOR GRADING FOR CROSS SLOPE CUT AND FILL MAY BE REQUIRED.
- REMOVE REFUSE SOILS AS DIRECTED BY THE PROJECT ENGINEER. DO NOT PLACE IN AN AREA THAT IMPEDES STORM WATER DRAINAGE.
- ROADWAY WIDTH TO BE DETERMINED BY CLIENT.
   THE LIMITED USE PERVIOUS ACCESS ROAD CROSS SLOPE SHALL BE 1.5% IN MOST CASES AND SHOULD NOT EXCEED 6%. THE LONGITUDINAL SLOPE OF THE ACCESS DRIVE SHOULD NOT
- EXCEED 15%.

  9. LIMITED USE PERVIOUS ACCESS ROAD IS NOT INTENDED TO BE UTILIZED FOR CONSTRUCTION WHICH MAY SUBJECT THE ACCESS TO SEDIMENT TRACKING. THIS SPECIFICATION IS TO BE DEVELOPED FOR POST-CONSTRUCTION USE. SOIL RESTORATION PRACTICES MAY BE

APPLICABLE TO RESTORE CONSTRUCTION RELATED COMPACTION TO PRE-EXISTING

CONDITIONS AND SHOULD BE VERIFIED BY SOIL PENETROMETER READINGS. THE
PENETROMETER READINGS SHALL BE COMPARED TO THE RESPECTIVE RECORDED READINGS
TAKEN PRIOR TO CONSTRUCTION, EVERY 100 LINEAR FEET ALONG THE PROPOSED ROADWAY.

10. TO ENSURE THAT SOIL IS NOT TRACKED ONTO THE LIMITED USE PERVIOUS ACCESS ROAD, IT
SHALL NOT BE USED BY CONSTRUCTION VEHICLES TRANSPORTING SOIL, FILL MATERIAL, ETC. IF
THE LIMITED USE PERVIOUS ACCESS IS COMPLETED DURING THE INITIAL PHASES OF
CONSTRUCTION AND UTILIZED TO REMOVE SEDIMENT FROM CONSTRUCTION VEHICLES AND

EQUIPMENT PRIOR TO ENTERING THE LIMITED USE PERVIOUS ACCESS ROAD FROM ANY

- LOCATION ON, OR OFF SITE. MAINTENANCE OF THE PERVIOUS ACCESS ROAD WILL BE REQUIRED IF SEDIMENT IS OBSERVED WITHIN THE CLEAN STONE.

  11. THE LIMITED USE PERVIOUS ACCESS ROAD SHALL NOT BE CONSTRUCTED OR USED UNTIL ALL AREAS SUBJECT TO RUNOFF ONTO THE PERVIOUS ACCESS HAVE ACHIEVED FINAL
- 12. PROJECTS SHOULD AVOID INSTALLATION OF THE LIMITED USE PERVIOUS ACCESS ROAD IN POORLY DRAINED ARES, HOWEVER IF NO ALTERNATIVE LOCATION IS AVAILABLE, THE PROJECT SHALL UTILIZE WOVEN GEOTEXTILE MATERIAL AS DETAILED IN FOLLOWING NOTES.
- 13. THE DRAINAGE DITCH IS OFFERED IN THE DETAIL FOR CIRCUMSTANCES WHEN CONCENTRATED FLOW COULD NOT BE AVOIDED. THE INTENTION OF THE DESIGN IS TO MINIMIZE ALTERATIONS TO HYDROLOGY, HOWEVER WHEN DEALING WITH 5%-15% GRADES NOT PARALLEL TO THE CONTOUR, A ROADSIDE DITCH MAY BE REQUIRED. THE NYS STANDARDS AND SPECIFICATIONS FOR EROSION AND SEDIMENT CONTROLS FOR GRASSED WATERWAYS AND VEGETATED WATERWAYS ARE APPLICABLE FOR SIZING AND STABILIZATION. DIMENSIONS FOR THE GRASSED WATERWAY SPECIFICATION WOULD BE DESIGNED FOR PROJECT SPECIFIC HYDROLOGIC RUNOFF CALCULATIONS, AND A SEPARATE DETAIL FOR THE SPECIFIC GRASSED WATERWAY WOULD BE INCLUDED IN THIS PRACTICE. RUNOFF DISCHARGE WILL BE SUBJECT TO THE OUTLET REQUIREMENTS OF THE REFERENCED STANDARD. INCREASED POST-DEVELOPMENT RUNOFF FROM THE ASSOCIATED ROADSIDE DITCH MAY REQUIRE
- ADDITIONAL PRACTICES TO ATTENUATE RUNOFF TO PRE-DEVELOPMENT CONDITIONS.

  14. IF A ROADSIDE DITCH IS NOT UTILIZED TO CAPTURE RUNOFF FROM THE ACCESS ROAD, THE PERVIOUS ACCESS ROAD WILL HAVE A WELL-ESTABLISHED PERENNIAL VEGETATIVE COVER, WHICH SHALL CONSIST OF UNIFORM VEGETATION (I.E. BUFFER), 20 FEET WIDE AND PARALLEL TO THE DOWN GRADIENT SIDE OF THE ACCESS ROAD. POST-CONSTRICTION OPERATION AND MAINTENANCE PRACTICES WILL MAINTAIN THIS VEGETATIVE COVER TO ENSURE FINAL
- STABILIZATION FOR THE LIFE OF THE ACCESS ROAD.

  15. THE DESIGN PROFESSIONAL MUST ACCOUNT FOR THE LIMITED USED PERVIOUS ACCESS ROAD IN THEIR SITE ASSESSMENT / HYDROLOGY ANALYSIS. IF THE HYDROLOGY ANALYSIS SHOWS THAT THE HYDROLOGY HAS BEEN ALTERED FROM PRE- TO POST-DEVELOPMENT CONDITIONS (SEE APPENDIX A OF GP-0-20-001 FOR THE DEFINITION OF "ALTER THE HYDROLOGY..."), THE DESIGN MUST INCLUDE THE NECESSARY DETENTION/RETENTION PRACTICES TO ATTENUATE THE RATES (10 AND 100 YEAR EVENTS) TO PRE-DEVELOPMENT CONDITIONS.



2 Winners Circle, Suite 102 Albany, NY 12205 www.bergmannpc.com office: 518.862.0325

**HESP SOLAR, LLC** 

## GRANITE KNOLLS PARK SOLAR PROJECT

2975 STONEY STREET MOHEGAN LAKE, NY 10547

Date Revised	Description
10/27/2021	REVISED PER CLIENT COMMENTS
11/09/2021	REVISED PER CLIENT COMMENTS
01/06/2022	REVISED PER CLIENT COMMENTS
03/01/2022	REVISED PER TOWN COMMENTS
04/08/2022	REVISED PER TOWN COMMENTS
08/26/2022	REVISED PER TOWN COMMENTS

NOT FOR CONSTRUCTION

Copyright © Bergmann Associates, Architects, Engineers, Landscape Architects & Surveyors, D.P.C

Project Manager	Discipline Lead		
ECR	<u>ECR</u>		
Designer	Reviewer		
AG	ECR		
Date Issued	Project Number		
09/15/2021	15111.00		

Sheet Name

### **GRADING PLAN DETAILS**

Drowing Num

C007

75.0000/50/8





**HESP SOLAR, LLC** 

# GRANITE KNOLLS PARK SOLAR PROJECT

2975 STONEY STREET MOHEGAN LAKE, NY 10547

Date Revised	Description
10/27/2021	REVISED PER CLIENT COMMENTS
11/09/2021	REVISED PER CLIENT COMMENTS
01/06/2022	REVISED PER CLIENT COMMENTS
03/01/2022	REVISED PER TOWN COMMENTS
04/08/2022	REVISED PER TOWN COMMENTS
08/26/2022	REVISED PER TOWN COMMENTS

NOT FOR CONSTRUCTION

Copyright © Bergmann Associates, Architects, Engineers, Landscape Architects & Surveyors, D.P.C

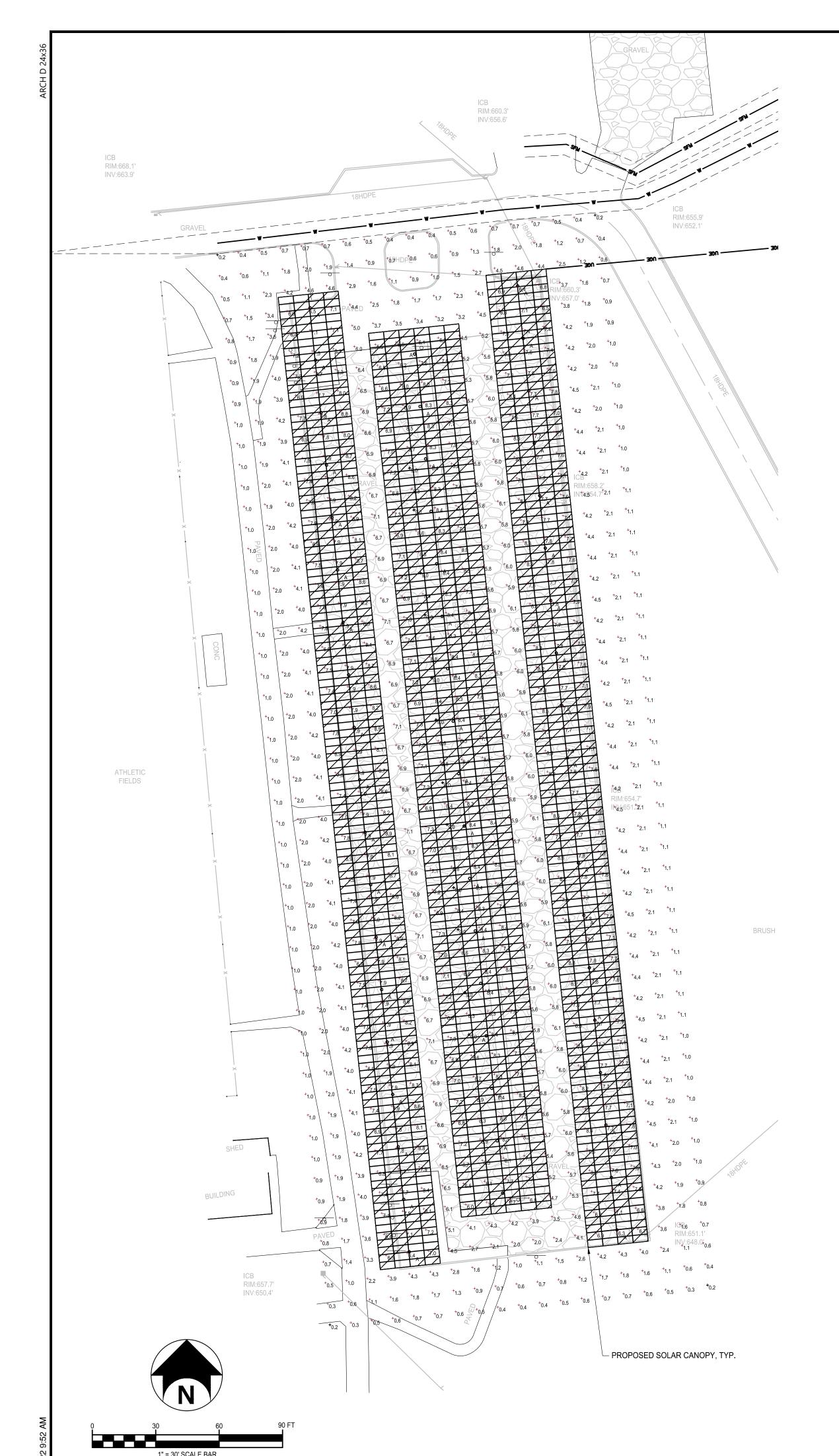
Project Manager	Discipline Lead		
ECR	ECR		
Designer	Reviewer		
AG	MDP		
Date Issued	Project Number		
09/15/2021	15111.00		

Sheet N

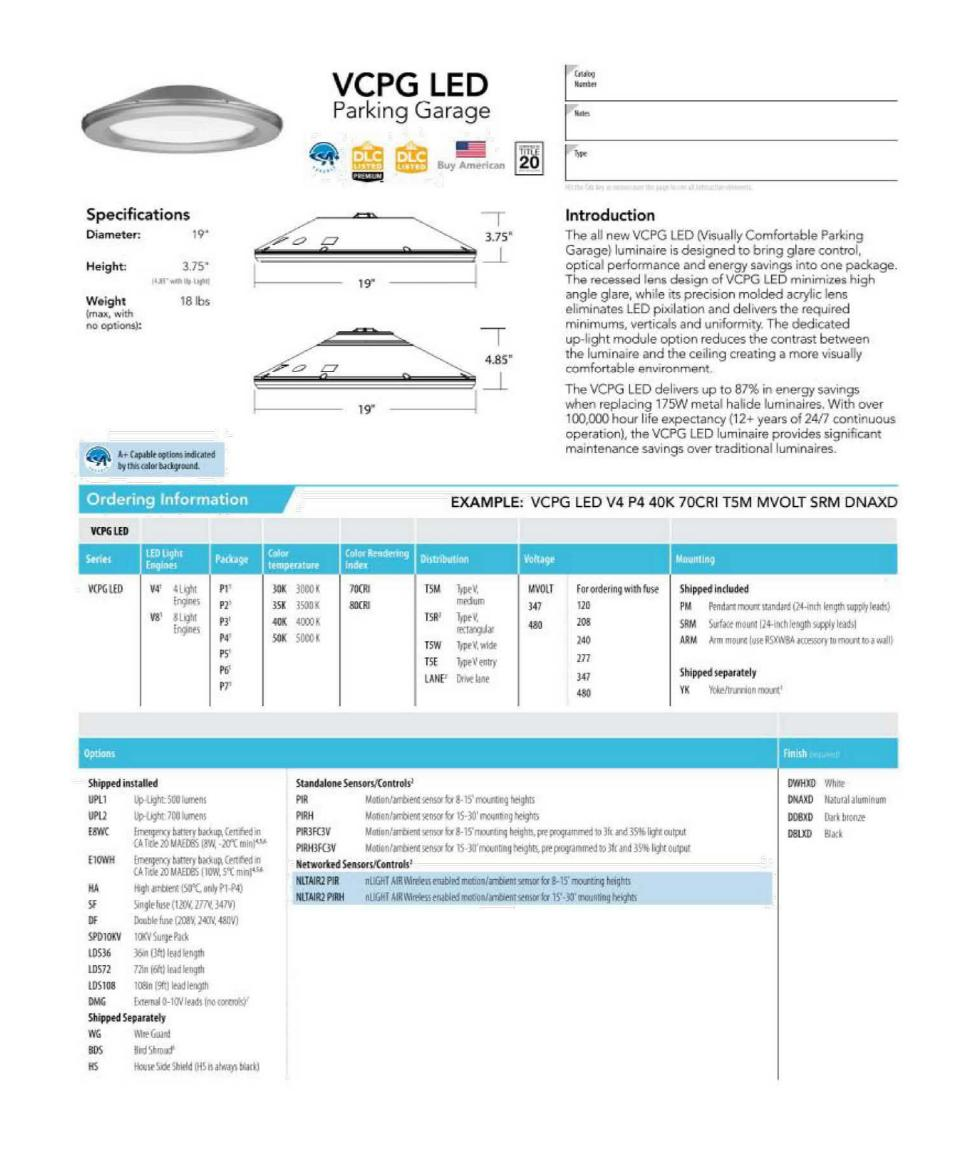
### LANDSCAPING/TREE MITIGATION SITE PLAN

Drowing Numb

C008



Schedule	2								
Symbol	Label	Image	QTY	Manufacturer	Catalog	Description	Lamp Output	LLF	Input Power
	A		55	Lithonia Lighting	VCPG LED P5 40K T5R MVOLT	VCPG LED WITH P5 - PERFORMANCE PACKAGE, 4000K, T5R OPTIC TYPE	10497	0.92	82.14





**HESP SOLAR, LLC** 

# GRANITE KNOLLS PARK SOLAR PROJECT

2975 STONEY STREET MOHEGAN LAKE, NY 10547

Date Revised	Description
10/27/2021	REVISED PER CLIENT COMMENTS
11/09/2021	REVISED PER CLIENT COMMENTS
01/06/2022	REVISED PER CLIENT COMMENTS
03/01/2022	REVISED PER TOWN COMMENTS
04/08/2022	REVISED PER TOWN COMMENTS
08/26/2022	REVISED PER TOWN COMMENTS

NOT FOR CONSTRUCTION

Copyright © Bergmann Associates, Architects, Engineers, Landscape Architects & Surveyors, D.P.C

Project Manager	Discipline Lead		
ECR	ECR		
Designer	Reviewer		
WD	ECR		
Date Issued	Project Number		
09/15/2021	15111.00		

Sheet Name

**LIGHTING PLAN** 

Drawing Numb

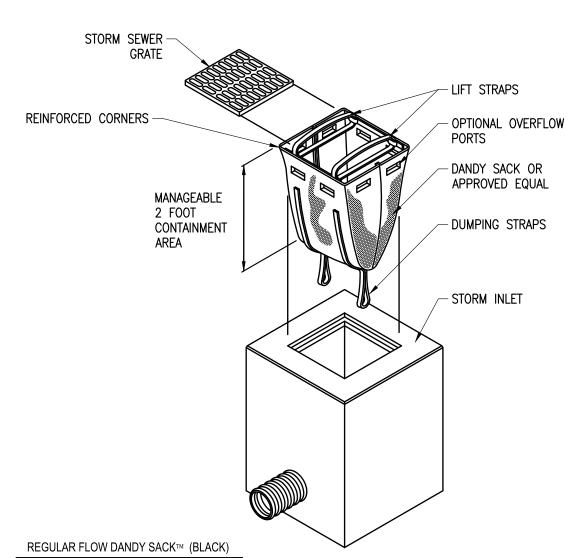
C009

#### \* MOUNTABLE BERM USED TO PROVIDE PROPER COVER FOR PIPE

1. REMOVE TOPSOIL PRIOR TO INSTALLATION OF ROCK CONSTRUCTION ENTRANCE. EXTEND ROCK OVER FULL WIDTH OF ENTRANCE.

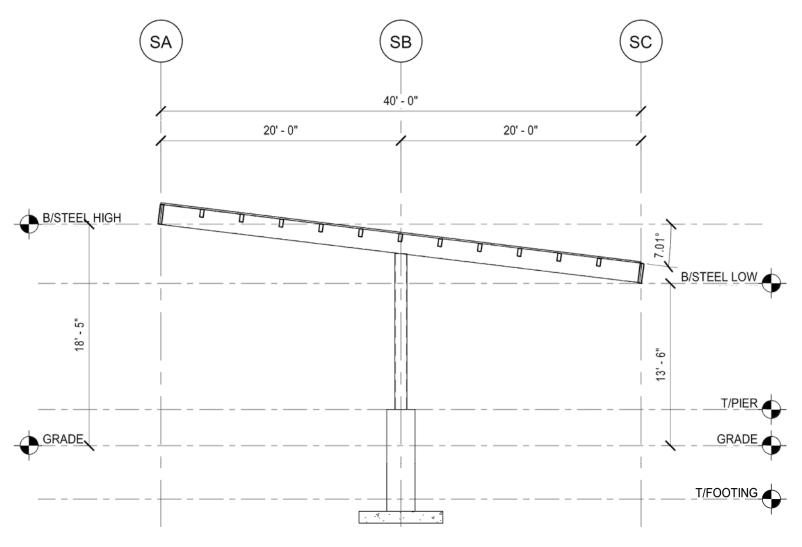
- 2. RUNOFF SHALL BE DIVERTED FROM ROADWAY TO A SUITABLE SEDIMENT REMOVAL BMP PRIOR TO ENTERING ROCK CONSTRUCTION ENTRANCE.
- MOUNTABLE BERM SHALL BE INSTALLED WHEREVER OPTIONAL CULVERT PIPE IS USED AND PROPER PIPE COVER AS SPECIFIED BY MANUFACTURER IS
- 4. MAINTENANCE: ROCK CONSTRUCTION ENTRANCE THICKNESS SHALL BE CONSTANTLY MAINTAINED TO THE SPECIFIED DIMENSIONS BY ADDING ROCK. A STOCKPILE SHALL BE MAINTAINED ON SITE FOR THIS PURPOSE. ALL SEDIMENT DEPOSITED ON PAVED ROADWAYS SHALL BE REMOVED AND RETURNED TO THE CONSTRUCTION SITE IMMEDIATELY. IF EXCESSIVE AMOUNTS OF SEDIMENT ARE BEING DEPOSITED ON ROADWAY, EXTEND LENGTH OF ROCK CONSTRUCTION ENTRANCE BY 50 FOOT INCREMENTS UNTIL CONDITION IS ALLEVIATED OR INSTALL WASH RACK, WASHING THE ROADWAY OR SWEEPING THE DEPOSITS INTO ROADWAY DITCHES, SEWERS, CULVERTS, OR OTHER DRAINAGE COURSES IS NOT ACCEPTABLE.

### STABILIZED CONSTRUCTION ENTRANCE

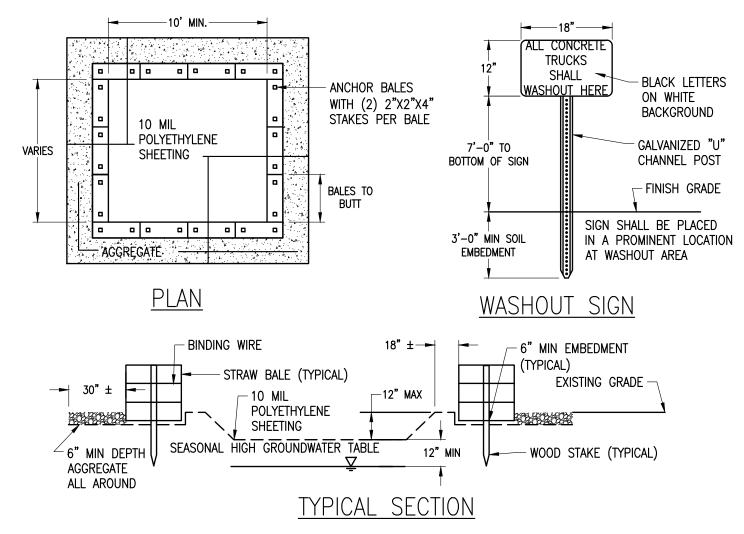


MECHANICAL PROPERTIES	TEST METHOD	UNITS	MARV
GRAB TENSILE STRENGTH	ASTM D 4632	kN (lbs)	1.78 (400) x 1.40 (315)
GRAB TENSILE ELONGATION	ASTM D 4632	%	15 x 15
PUNCTURE STRENGTH	ASTM D 4833	kN (lbs)	0.67 (150)
MULLEN BURST STRENGTH	ASTM D 3786	kPa (psi)	5506 (800)
TRAPEZOID TEAR STRENGTH	ASTM D 4533	kN (lbs)	0.67 (150) x 0.73 (165)
UV RESISTENCE	ASTM D 4355	%	90
APPARENT OPENING SIZE	ASTM D 4751	Mm (US Std Sieve)	0.425 (40)
FLOW RATE	ASTM D 4491	1/min/m² (gal/min/ft² )	2852 (70)
PERMITTIVITY	ASTM D 4491	Sec <sup>-1</sup>	0.90

FILTER SACK INLET PROTECTION



### TYPICAL SOLAR CARPORT CANOPY DETAIL



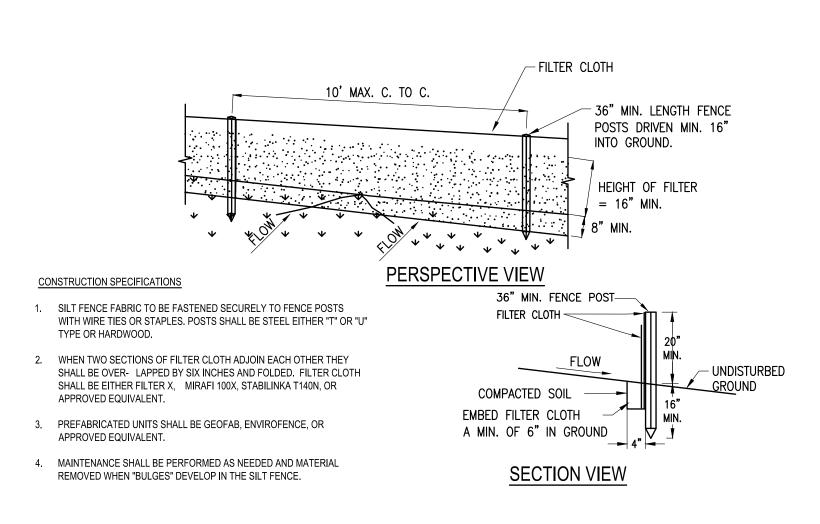
NOTES:

- 1. CONTAINMENT MUST BE STRUCTURALLY SOUND AND LEAK FREE
- AND CONTAIN ALL LIQUID WASTES.
- 4. WASHOUT AREA(S) SHALL BE INSTALLED IN A LOCATION EASILY ACCESSIBLE BY CONCRETE TRUCKS.

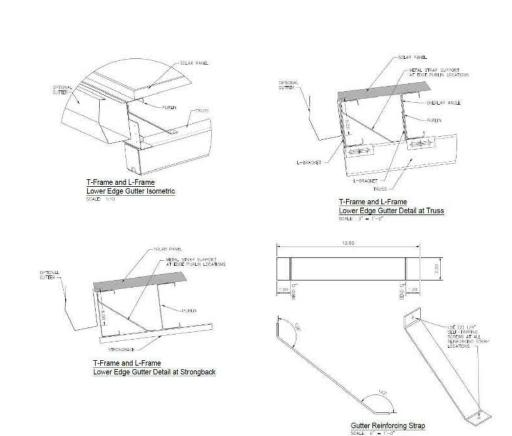
5. ONCE OR MORE AREAS MAY BE INSTALLED ON THE

- 2. CONTAINMENT DEVICES MUST BE OF SUFFICIENT QUANTITY OR VOLUME TO COMPLETELY CONTAIN THE LIQUID WASTES GENERATED.
  - CONSTRUCTION SITE AND MAY BE RELOCATED AS CONSTRUCTION PROGRESSES.
- 3. WASHOUT MUST BE CLEANED OR NEW FACILITIES CONSTRUCTED 6. AT LEAST WEEKLY REMOVE ACCUMULATION OF SAND AND AND READY TO USE ONCE WASHOUT IS 76% FULL. AGGREGATE AND DISPOSE OF PROPERLY.

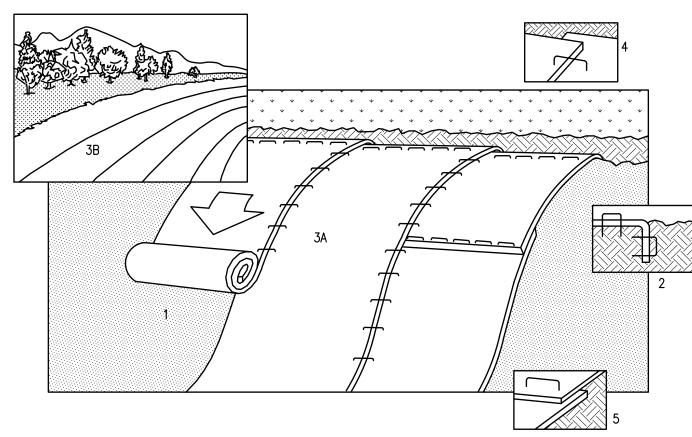
### **CONCRETE WASHOUT AREA**



SILT FENCE DETAIL



**SOLAR PANEL GUTTER DETAIL** 



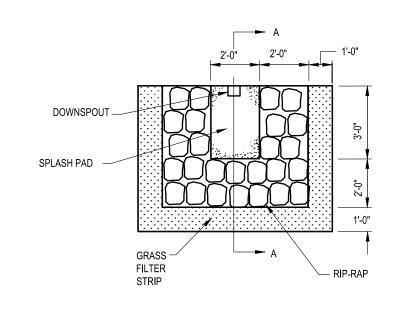
NOTE: REFER TO GENERAL STAPLE PATTERN GUIDE FOR CORRECT STAPLE PATTERN RECOMMENDATION FOR SLOP INSTALLATIONS.

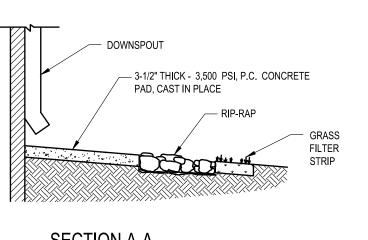
- PREPARE SOIL BEFORE INSTALLING BLANKETS, INCLUDING APPLICATION OF LIME, FERTILIZER, AND SEED. NOTE: WHEN USING CELL-O-SEED DO NOT SEED PREPARED
- 2. BEGIN AT THE TOP OF THE SLOPE BY ANCHORING THE BLANKET IN 6" DEEP X 6" WIDE TRENCH. BACKFILL AND COMPACT THE TRENCH AFTER STAPLING.
- 3. ROLL THE BLANKETS (A.) DOWN OR (B.) HORIZONTALLY ACROSS THE SLOPE.
- 4. THE EDGES OF PARALLEL BLANKETS MUST BE STAPLED WITH APPROXIMATELY 2" OVERLAP.
- 5. WHEN BLANKETS MUST BE SPLICED DOWN THE SLOPE, PLACE BLANKETS END OVER END (SHINGLE STYLE) WITH APPROXIMATELY 4" OVERLAP. STAPLE THROUGH OVERLAPPED AREA, APPROXIMATELY 12" APART.
- 6. MANUFACTURERS INSTALLATION INSTRUCTIONS SHALL SUPERCEDE THIS DETAIL.

#### INSTALLATION OF GEOSYNTHETICS EROSION CONTROL MATS

- 1. EROSION CONTROL MATS SHALL BE UTILIZED ON ALL SLOPES GREATER THAN 1:3 REQUIRING PERMANENT STABILIZATION.
- 2. SLOPES SHALL BE PREPARED AND EROSION CONTROL MATS SHALL BE INSTALLED, ANCHORED AND SOIL FILLED IN ACCORDANCE WITH THE MANUFACTURERS
- 3. SEEDING SHALL BE COMPLETED IN ACCORDANCE WITH THE PERMANENT SEEDING SPECIFICATIONS ABOVE PRIOR TO PLACEMENT OF THE EROSION CONTROL MAT. A SECOND APPLICATION OF PERMANENT SEEDING SHALL BE APPLIED AFTER THE MAT IS IN PLACE, PRIOR TO SOIL FILLING THE MAT.
- 4. CONTRACTOR SHALL BE RESPONSIBLE FOR MAINTENANCE, RESEEDING AND REPAIR OF MATS AND SLOPES UNTIL PERMANENT STABILIZATION IS ACHIEVED.

**EROSION CONTROL MAT INSTALLATION** 





SECTION A-A NOTE: A MINIMUM OF 50% OF THE RIP-RAP SHALL CONSIST OF STONES 6" TO 12" IN SIZE.

# **BERGMANN** ARCHITECTS ENGINEERS PLANNERS

2 Winners Circle, Suite 102 Albany, NY 12205 www.bergmannpc.com office: 518.862.0325

**HESP SOLAR, LLC** 

### **GRANITE KNOLLS** PARK SOLAR PROJECT

2975 STONEY STREET MOHEGAN LAKE, NY 10547

Description		
Description		
REVISED PER CLIENT COMMENTS		
REVISED PER CLIENT COMMENTS		
REVISED PER CLIENT COMMENTS		
REVISED PER TOWN COMMENTS		
REVISED PER TOWN COMMENTS		
REVISED PER TOWN COMMENTS		

NOT FOR CONSTRUCTION

Copyright © Bergmann Associates, Architects, Engineers, Landscape Architects & Surveyors, D.P.C

Project Manager	Discipline Lead
ECR	ECR
Designer	Reviewer
AG	MDP
Date Issued	Project Number
09/15/2021	15111.00

Sheet Name

**DETAILS I** 

UPI	LAND SEED MIX	
LOW-GROWING WILDF	LOWER & GRASS MIX - ERNMX #156	
SEEDING RATE: 20 LB PER ACRE WITH	A COVER CROP OF GRAIN RYE AT 30 LB PER ACRE	
SCIENTIFIC NAME	COMMON NAME	% OF MIX
FESTUCA OVINA	SHEEP FESCUE, VARIETY NOT STATED	63.60%
LOLIUM MULTIFLORUM (L. PERENNE VAR. ITALICUM)	ANNUAL RYEGRASS	17%
LINUM PERENNE SSP. LEWISII	PERENNIAL BLUE FLAX	8%
RUDBECKIA HIRTA	BLACKEYED SUSAN, COASTAL PLAIN NC ECOTYPE	2%
COREOPSIS LANCEOLATA	LANCELEAF COREOPSIS, COASTAL PLAIN NC ECOTYPE	2%
CHRYSANTHEMUM LEUCANTHEMUM	OXEYE DAISY	2%
CHRYSANTHEMUM MAXIMUM	SHASTA DAISY	1%
CHAMAECRISTA FASCICULATA (CASSIA F.)	PARTRIDGE PEA, PA ECOTYPE	1%
PAPAVER RHOEAS, SHIRLEY MIX	CORN POPPY/SHIRLEY MIX	1%
ACHILLEA MILLEFOLIUM	COMMON YARROW	0.5%
ASTER OBLONGIFOLIUS (SYMPHYOTRICHUM OBLONGIFOLIUM)	AROMATIC ASTER, PA ECOTYPE	0.5%
EUPATORIUM COELESTINUM (CONOCLINIUM C.)	MISTFLOWER, VA ECOTYPE	0.5%
MONARDA PUNCTATA, COASTAL PLAIN SC ECOTYPE	SPOTTED BEEBALM, COASTAL PLAIN SC ECOTYPE	0.5%
ASCLEPIAS TUBEROSA	BUTTERFLY MILKWEED	0.3%
PYCNANTHEMUM TENUIFOLIUM	SLENDER MOUNTAINMINT	0.1%
		•
COMPA	ANY INFORMATION	
ERNST CON	ISERVATION SEEDS, INC.	
ADDRESS: 8884 MER	RCER PIKE, MEADVILLE, PA 16335	
РНО	NE: (800) 873-3321	
WEB: HTTP:	//WWW.ERNSTSEED.COM	

\*OR APPROVED EQUIVALENT

	SOIL A	AMENDMENT A	PPLICATION RA	TE EQUIVALEN	TS
SO	IL AMENDMENT	PER ACRE	PER 1,000 SQ. FT.	PER 1,000 SQ. YD.	NOTES
ERMANENT SEEDING	AGRICULTURAL LIME	6 TONS	240 LB.	2,480 LB.	OR AS PER SOIL TEST: MAY NOT BE
PERM/ SEE	10-10-20 FERTILIZER	1,000 L.B.	25 LB.	210 LB.	REQUIRED IN AGRICULTURAL FIELDS
EMPORARY SEEDING	AGRICULTURAL LIME	1 TON	40 LB.	410 LB.	TYPICALLY NOT REQUIRED FOR
TEMPC SEE	10-10-20 FERTILIZER	500 LB.	12.5 LB.	100 LB.	TOPSOIL STOCKPILES

COMF	POST STANDARDS
ORGANIC MATTER CONTENT	80% - 100% (DRY WEIGHT BASIS)
ORGANIC PORTION	FIBROUS AND ELONGATED
рН	5.5 - 8.0
MOISTURE CONTENT	35% - 55%
PARTICLE SIZE	98% PASS THROUGH 1" SCREEN
SOLUBLE SALT CONCENTRATION	5.0 dS/m (mmhos/cm) MAXIMUM

	MULCH /	APPLICATION R	ATES		
	APPLICATION RATE (MIN.)				
MULCH TYPE	PER ACRE	PER 1,000 SQ. FT.	PER 1,000 SQ. YD.	NOTES	
STRAW	3 TONS	140 LB.	1,240 LB.	EITHER WHEAT OR OAT STRAW, FREE OF WEEDS, NOT CHOPPED OR FINELY BROKEN	
HAY	3 TONS	140 LB.	1,240 LB.	TIMOTHY, MIXED CLOVER AND TIMOTHY, OR OTHER NATIVE FORAGE GRASSES	
WOOD CELLULOSE	1,500 LB.	35 LB.	310 LB.	DO NOT USE ALONE IN WINTER, DURING HOT AND DRY WEATHER OR ON STEEP SLOPES (> 3:1)	
WOOD	1,000 LB. CELLULOSE	25 LB.	210 LB.	WHEN USED OVER STRAW OR HAY	
WOOD CHIPS	4 - 6 TONS	185 - 275 LB.	1,650 - 2,500 LB.	MAY PREVENT GERMINATION OF GRASSES AND LEGUMES	

### NOTES:

- 1. WHEN FINAL GRADE IS ACHIEVED DURING NON-GERMINATING MONTHS, THE AREA SHOULD BE TEMPORARILY STABILIZED UNTIL THE BEGINNING OF THE NEXT PLANTING SEASON.
- 2. MULCHES SHOULD BE APPLIED AT THE RATES SHOWN IN THE MULCH APPLICATION RATES TABLE. VERY LITTLE BARE GROUND SHOULD BE VISIBLE THROUGH THE MULCH.
- 3. STRAW AND HAY MULCH SHOULD BE ANCHORED OR TACKIFIED IMMEDIATELY AFTER APPLICATION TO PREVENT BEING WINDBLOWN.
- 4. TOPSOIL SHOULD BE UNIFORMLY DISTRIBUTED ACROSS THE DISTURBED AREA TO A DEPTH OF 4 INCHES MINIMUM. SPREADING SHOULD BE DONE IN SUCH A MANNER THAT SEEDING CAN PROCEED WITH A MINIMUM OF ADDITIONAL PREPARATION OR TILLAGE.
- 5. TOPSOIL SHOULD NOT BE PLACED WHILE THE TOPSOIL OF SUBSOIL IS IN A FROZEN OR MUDDY CONDITION, WHEN THE SUBSOIL IS EXCESSIVELY WET, OR IN A CONDITION THAT MAY OTHERWISE BE DETRIMENTAL TO PROPER GRADING AND SEEDBED PREPARATION.
- 6. WHEN USED AS A MULCH REPLACEMENT, THE APPLICATION RATE (THICKNESS) OF THE COMPOST SHOULD BE 1/2" TO 3/4". COMPOST SHOULD BE PLACED EVENLY AND SHOULD PROVIDE 100% SOIL COVERAGE. NO SOIL SHOULD BE VISIBLE.
- 7. BLANKETING SHALL BE USED ON ALL SLOPES 3H:1V OR STEEPER OR AS NOTED ON THE PLANS.
- 8. PERMANENT STABILIZATION SHALL BE INSTALLED IMMEDIATELY UPON COMPLETION OF EARTH DISTURBANCE.

BERGMANN
ARCHITECTS ENGINEERS PLANNERS

2 Winners Circle, Suite 102 Albany, NY 12205 www.bergmannpc.com office: 518.862.0325

**HESP SOLAR, LLC** 

# GRANITE KNOLLS PARK SOLAR PROJECT

2975 STONEY STREET MOHEGAN LAKE, NY 10547

Date Revised	Description
10/27/2021	REVISED PER CLIENT COMMENTS
11/09/2021	REVISED PER CLIENT COMMENTS
01/06/2022	REVISED PER CLIENT COMMENTS
03/01/2022	REVISED PER TOWN COMMENTS
04/08/2022	REVISED PER TOWN COMMENTS
08/26/2022	REVISED PER TOWN COMMENTS

NOT FOR CONSTRUCTION

Copyright © Bergmann Associates, Architects, Engineers, Landscape Architects & Surveyors, D.P.C

Project Manager	Discipline Lead
ECR	ECR
Designer	Reviewer
AG	MDP
Date Issued	Project Number
09/15/2021	15111,00

Sheet Name

**DETAILS II** 

Drawing Numbo

C01

SITE STABILIZATION - SEED MIX

N.T.S.