Full Environmental Assessment Form Part 1 - Project and Setting

Instructions for Completing Part 1

Part 1 is to be completed by the applicant or project sponsor. Responses become part of the application for approval or funding, are subject to public review, and may be subject to further verification.

Complete Part 1 based on information currently available. If additional research or investigation would be needed to fully respond to any item, please answer as thoroughly as possible based on current information; indicate whether missing information does not exist, or is not reasonably available to the sponsor; and, when possible, generally describe work or studies which would be necessary to update or fully develop that information.

Applicants/sponsors must complete all items in Sections A & B. In Sections C, D & E, most items contain an initial question that must be answered either "Yes" or "No". If the answer to the initial question is "Yes", complete the sub-questions that follow. If the answer to the initial question is "No", proceed to the next question. Section F allows the project sponsor to identify and attach any additional information. Section G requires the name and signature of the applicant or project sponsor to verify that the information contained in Part 1 is accurate and complete.

A. Project and Applicant/Sponsor Information.

Name of Action or Project:		
Project Location (describe, and attach a general location map):		
Brief Description of Proposed Action (include purpose or need):		
Name of Applicant/Sponsor:	Telephone:	
	E-Mail:	
Address:		
City/PO:	State:	Zip Code:
Project Contact (if not same as sponsor; give name and title/role):	Telephone:	
	E-Mail:	
Address:		
City/PO:	State:	Zip Code:
Property Owner (if not same as sponsor):	Telephone:	
	E-Mail:	
Address:		
City/PO:	State:	Zip Code:

B. Government Approvals

B. Government Approvals, Funding, or Sponassistance.)	nsorship. ("Funding" includes grants, loans, tax	relief, and any other	forms of financial
Government Entity	If Yes: Identify Agency and Approval(s) Required	Application (Actual or p	
a. City Counsel, Town Board, ☐ Yes ☐ No or Village Board of Trustees			
b. City, Town or Village ☐ Yes ☐ No Planning Board or Commission			
c. City, Town or ☐ Yes ☐ No Village Zoning Board of Appeals			
d. Other local agencies □ Yes □ No			
e. County agencies □ Yes □ No			
f. Regional agencies □ Yes □ No			
g. State agencies □ Yes □ No			
h. Federal agencies □ Yes □ No			
i. Coastal Resources.i. Is the project site within a Coastal Area, or	or the waterfront area of a Designated Inland Wa	terway?	□ Yes □ No
ii. Is the project site located in a communityiii. Is the project site within a Coastal Erosion	with an approved Local Waterfront Revitalizati Hazard Area?	on Program?	□ Yes □ No □ Yes □ No
C. Planning and Zoning			
C.1. Planning and zoning actions.			
only approval(s) which must be granted to enal • If Yes, complete sections C, F and G.	mendment of a plan, local law, ordinance, rule of the proposed action to proceed? In plete all remaining sections and questions in Page 1.	-	□ Yes □ No
C.2. Adopted land use plans.	· · · · · · · · · · · · · · · · · · ·		
a. Do any municipally- adopted (city, town, vil where the proposed action would be located?		include the site	□ Yes □ No
If Yes, does the comprehensive plan include spewould be located?		oposed action	□ Yes □ No
b. Is the site of the proposed action within any l Brownfield Opportunity Area (BOA); design or other?) If Yes, identify the plan(s):	ocal or regional special planning district (for ex ated State or Federal heritage area; watershed m		□ Yes □ No
c. Is the proposed action located wholly or part	ially within an area listed in an adopted municip	al open space plan,	□ Yes □ No
or an adopted municipal farmland protection If Yes, identify the plan(s):			

C.3. Zoning		
a. Is the site of the proposed action located in a municipality with an adopted zoning la If Yes, what is the zoning classification(s) including any applicable overlay district?	w or ordinance.	□ Yes □ No
b. Is the use permitted or allowed by a special or conditional use permit?	(Permitted use)	□ Yes □ No
c. Is a zoning change requested as part of the proposed action? If Yes, i. What is the proposed new zoning for the site?		□ Yes □ No
C.4. Existing community services.		
a. In what school district is the project site located?		
b. What police or other public protection forces serve the project site?		
c. Which fire protection and emergency medical services serve the project site?		
d. What parks serve the project site?		
D. Project Details		
D.1. Proposed and Potential Development		
a. What is the general nature of the proposed action (e.g., residential, industrial, comme components)?	rcial, recreational; if mixed	, include all
b. a. Total acreage of the site of the proposed action?	acres	
b. Total acreage to be physically disturbed? c. Total acreage (project site and any contiguous properties) owned or controlled by the applicant or project sponsor?	_ acres	
c. Is the proposed action an expansion of an existing project or use? i. If Yes, what is the approximate percentage of the proposed expansion and identify square feet)? % Units:		☐ Yes ☐ No housing units,
d. Is the proposed action a subdivision, or does it include a subdivision?		□ Yes □ No
If Yes, i. Purpose or type of subdivision? (e.g., residential, industrial, commercial; if mixed, s	specify types)	
ii. Is a cluster/conservation layout proposed?iii. Number of lots proposed?		□ Yes □ No
e. Will the proposed action be constructed in multiple phases?		□ Yes □ No
 i. If No, anticipated period of construction: ii. If Yes: Total number of phases anticipated 	_ months	= 165 = 110

IC XV 1	\square Yes \square No
If Yes, show numbers of units proposed.	
One Family Two Family Three Family Multiple Family (four or more)	
Initial Phase	
At completion of all phases	
of an phases	
g. Does the proposed action include new non-residential construction (including expansions)?	□ Yes □ No
If Yes,	
i. Total number of structuresii. Dimensions (in feet) of largest proposed structure:height;width; and length	
iii. Approximate extent of building space to be heated or cooled: square feet	
h. Does the proposed action include construction or other activities that will result in the impoundment of any	□ Yes □ No
liquids, such as creation of a water supply, reservoir, pond, lake, waste lagoon or other storage?	
If Yes,	
 i. Purpose of the impoundment:	
ii. If a water impoundment, the principal source of the water: □ Ground water □ Surface water stream	ms □ Other specify:
iii. If other than water, identify the type of impounded/contained liquids and their source.	
iv. Approximate size of the proposed impoundment.Volume: million gallons; surface area:v. Dimensions of the proposed dam or impounding structure: height; length	acres
vi. Construction method/materials for the proposed dam or impounding structure (e.g., earth fill, rock, wood, cond	crete):
D.2. Project Operations	
a. Does the proposed action include any excavation, mining, or dredging, during construction, operations, or both?	□ Yes □ No
(Not including general site preparation, grading or installation of utilities or foundations where all excavated	
materials will remain onsite) If Yes:	
<i>i</i> .What is the purpose of the excavation or dredging?	
ii. How much material (including rock, earth, sediments, etc.) is proposed to be removed from the site?	
ii. How much material (including rock, earth, sediments, etc.) is proposed to be removed from the site?	
 ii. How much material (including rock, earth, sediments, etc.) is proposed to be removed from the site? Volume (specify tons or cubic yards): Over what duration of time? 	
ii. How much material (including rock, earth, sediments, etc.) is proposed to be removed from the site?Volume (specify tons or cubic yards):	e of them.
 ii. How much material (including rock, earth, sediments, etc.) is proposed to be removed from the site? Volume (specify tons or cubic yards): Over what duration of time? 	e of them.
 ii. How much material (including rock, earth, sediments, etc.) is proposed to be removed from the site? Volume (specify tons or cubic yards): Over what duration of time? iii. Describe nature and characteristics of materials to be excavated or dredged, and plans to use, manage or dispose 	
 ii. How much material (including rock, earth, sediments, etc.) is proposed to be removed from the site? Volume (specify tons or cubic yards): Over what duration of time? 	e of them. □ Yes □ No
 ii. How much material (including rock, earth, sediments, etc.) is proposed to be removed from the site? Volume (specify tons or cubic yards): Over what duration of time? iii. Describe nature and characteristics of materials to be excavated or dredged, and plans to use, manage or dispose iv. Will there be onsite dewatering or processing of excavated materials? If yes, describe. 	
 ii. How much material (including rock, earth, sediments, etc.) is proposed to be removed from the site? Volume (specify tons or cubic yards): Over what duration of time? iii. Describe nature and characteristics of materials to be excavated or dredged, and plans to use, manage or dispose iv. Will there be onsite dewatering or processing of excavated materials? If yes, describe. v. What is the total area to be dredged or excavated? 	
 ii. How much material (including rock, earth, sediments, etc.) is proposed to be removed from the site? Volume (specify tons or cubic yards): Over what duration of time? iii. Describe nature and characteristics of materials to be excavated or dredged, and plans to use, manage or dispose iv. Will there be onsite dewatering or processing of excavated materials? If yes, describe. v. What is the total area to be dredged or excavated? vi. What is the maximum area to be worked at any one time? acres 	
 ii. How much material (including rock, earth, sediments, etc.) is proposed to be removed from the site? Volume (specify tons or cubic yards): Over what duration of time? iii. Describe nature and characteristics of materials to be excavated or dredged, and plans to use, manage or dispose iv. Will there be onsite dewatering or processing of excavated materials? If yes, describe. v. What is the total area to be dredged or excavated? 	□ Yes □ No
 ii. How much material (including rock, earth, sediments, etc.) is proposed to be removed from the site? Volume (specify tons or cubic yards): Over what duration of time? iii. Describe nature and characteristics of materials to be excavated or dredged, and plans to use, manage or dispose iv. Will there be onsite dewatering or processing of excavated materials? If yes, describe. v. What is the total area to be dredged or excavated? vi. What is the maximum area to be worked at any one time? acres vii. What would be the maximum depth of excavation or dredging? feet viii. Will the excavation require blasting? 	□ Yes □ No
 ii. How much material (including rock, earth, sediments, etc.) is proposed to be removed from the site? Volume (specify tons or cubic yards): Over what duration of time? iii. Describe nature and characteristics of materials to be excavated or dredged, and plans to use, manage or dispose iv. Will there be onsite dewatering or processing of excavated materials? If yes, describe. v. What is the total area to be dredged or excavated? 	□ Yes □ No
 ii. How much material (including rock, earth, sediments, etc.) is proposed to be removed from the site? Volume (specify tons or cubic yards): Over what duration of time? iii. Describe nature and characteristics of materials to be excavated or dredged, and plans to use, manage or dispose iv. Will there be onsite dewatering or processing of excavated materials? If yes, describe. v. What is the total area to be dredged or excavated? vi. What is the maximum area to be worked at any one time? acres vii. What would be the maximum depth of excavation or dredging? feet viii. Will the excavation require blasting? 	□ Yes □ No
 ii. How much material (including rock, earth, sediments, etc.) is proposed to be removed from the site? Volume (specify tons or cubic yards): Over what duration of time? iii. Describe nature and characteristics of materials to be excavated or dredged, and plans to use, manage or dispose iv. Will there be onsite dewatering or processing of excavated materials? If yes, describe. v. What is the total area to be dredged or excavated? vi. What is the maximum area to be worked at any one time? acres vii. What would be the maximum depth of excavation or dredging? feet viii. Will the excavation require blasting? 	□ Yes □ No
 ii. How much material (including rock, earth, sediments, etc.) is proposed to be removed from the site? Volume (specify tons or cubic yards):	□ Yes □ No
 ii. How much material (including rock, earth, sediments, etc.) is proposed to be removed from the site? Volume (specify tons or cubic yards): Over what duration of time? iii. Describe nature and characteristics of materials to be excavated or dredged, and plans to use, manage or dispose iv. Will there be onsite dewatering or processing of excavated materials? If yes, describe. v. What is the total area to be dredged or excavated? acres vi. What is the maximum area to be worked at any one time? acres vii. What would be the maximum depth of excavation or dredging? feet viii. Will the excavation require blasting? ix. Summarize site reclamation goals and plan: b. Would the proposed action cause or result in alteration of, increase or decrease in size of, or encroachment into any existing wetland, waterbody, shoreline, beach or adjacent area? 	□ Yes □ No
 ii. How much material (including rock, earth, sediments, etc.) is proposed to be removed from the site? Volume (specify tons or cubic yards):	□ Yes □ No □ Yes □ No
 ii. How much material (including rock, earth, sediments, etc.) is proposed to be removed from the site? Volume (specify tons or cubic yards): Over what duration of time? iii. Describe nature and characteristics of materials to be excavated or dredged, and plans to use, manage or dispose iv. Will there be onsite dewatering or processing of excavated materials? If yes, describe. v. What is the total area to be dredged or excavated? acres vi. What is the maximum area to be worked at any one time? acres vii. What would be the maximum depth of excavation or dredging? feet viii. Will the excavation require blasting? ix. Summarize site reclamation goals and plan: b. Would the proposed action cause or result in alteration of, increase or decrease in size of, or encroachment into any existing wetland, waterbody, shoreline, beach or adjacent area? 	□ Yes □ No □ Yes □ No □ Yes □ No □ Yes □ No er or geographic

Hallock Mills is a state-regulated wetland (also a Federal Wetland) on the parcel NW of the subject parcel. It has a 100' regulated buffer under DEC.

See attached DEC Environmental Resource mapper results. Project will impact approximately 920 sf of wetlands and encroach the adjacent area.

ii. Describe how the proposed action would affect that waterbody or wetland, e.g. excavation, fill, placem alteration of channels, banks and shorelines. Indicate extent of activities, alterations and additions in sq	
iii. Will the proposed action cause or result in disturbance to bottom sediments? If Yes, describe:	Yes □ No
<i>iv</i> . Will the proposed action cause or result in the destruction or removal of aquatic vegetation? If Yes:	□ Yes □ No
acres of aquatic vegetation proposed to be removed:	
expected acreage of aquatic vegetation remaining after project completion:	
• purpose of proposed removal (e.g. beach clearing, invasive species control, boat access):	
proposed method of plant removal:	
if chemical/herbicide treatment will be used, specify product(s):	
v. Describe any proposed reclamation/mitigation following disturbance:	
. Will the proposed action use, or create a new demand for water?	□ Yes □ No
Yes:	
i. Total anticipated water usage/demand per day: gallons/day	
ii. Will the proposed action obtain water from an existing public water supply?	□ Yes □ No
Yes:	
Name of district or service area:	
Does the existing public water supply have capacity to serve the proposal? Let be a principle of the principle of the proposal.	□ Yes □ No
• Is the project site in the existing district?	□ Yes □ No
Is expansion of the district needed?	□ Yes □ No
Do existing lines serve the project site? Will be a serve the project site?	□ Yes □ No
ii. Will line extension within an existing district be necessary to supply the project? Yes:	□ Yes □ No
Describe extensions or capacity expansions proposed to serve this project:	
Source(s) of supply for the district:	
iv. Is a new water supply district or service area proposed to be formed to serve the project site? Yes:	□ Yes □ No
Applicant/sponsor for new district:	
Date application submitted or anticipated:	
Proposed source(s) of supply for new district:	
v. If a public water supply will not be used, describe plans to provide water supply for the project:	
vi. If water supply will be from wells (public or private), what is the maximum pumping capacity:	_ gallons/minute.
. Will the proposed action generate liquid wastes?	□ Yes □ No
Yes:	
i. Total anticipated liquid waste generation per day: gallons/day	11 . 1
ii. Nature of liquid wastes to be generated (e.g., sanitary wastewater, industrial; if combination, describe a approximate volumes or proportions of each):	
approximate volumes of proportions of each).	
i. Will the proposed action use any existing public wastewater treatment facilities? If Yes:	□ Yes □ No
Name of wastewater treatment plant to be used:	
Name of district:	
 Does the existing wastewater treatment plant have capacity to serve the project? 	□ Yes □ No
 Is the project site in the existing district? 	□ Yes □ No
 Is expansion of the district needed? 	□ Yes □ No

Do existing sewer lines serve the project site?	□ Yes □ No
• Will a line extension within an existing district be necessary to serve the project?	□ Yes □ No
If Yes:	
Describe extensions or capacity expansions proposed to serve this project:	
iv. Will a new wastewater (sewage) treatment district be formed to serve the project site?	□ Yes □ No
If Yes:	
Applicant/sponsor for new district:	
Date application submitted or anticipated:	
What is the receiving water for the wastewater discharge?	
v. If public facilities will not be used, describe plans to provide wastewater treatment for the project, including speci	fying proposed
receiving water (name and classification if surface discharge or describe subsurface disposal plans):	
vi. Describe any plans or designs to capture, recycle or reuse liquid waste:	
e. Will the proposed action disturb more than one acre and create stormwater runoff, either from new point sources (i.e. ditches, pipes, swales, curbs, gutters or other concentrated flows of stormwater) or non-point	□ Yes □ No
sources (i.e. thenes, pipes, swales, curbs, guiters of other concentrated flows of stormwater) of non-point source (i.e. sheet flow) during construction or post construction?	
If Yes:	
i. How much impervious surface will the project create in relation to total size of project parcel?	
Square feet or acres (impervious surface)	
Square feet or acres (parcel size)	
ii. Describe types of new point sources.	
iii. Where will the stormwater runoff be directed (i.e. on-site stormwater management facility/structures, adjacent pr groundwater, on-site surface water or off-site surface waters)?	
If to surface waters, identify receiving water bodies or wetlands:	
Will stormwater runoff flow to adjacent properties?	□ Yes □ No
<i>iv.</i> Does the proposed plan minimize impervious surfaces, use pervious materials or collect and re-use stormwater?	□ Yes □ No
f. Does the proposed action include, or will it use on-site, one or more sources of air emissions, including fuel	□ Yes □ No
combustion, waste incineration, or other processes or operations?	
If Yes, identify: i. Mobile sources during project operations (e.g., heavy equipment, fleet or delivery vehicles)	
i. Woone sources during project operations (e.g., neavy equipment, freet of derivery vehicles)	
ii. Stationary sources during construction (e.g., power generation, structural heating, batch plant, crushers)	
iii. Stationary sources during operations (e.g., process emissions, large boilers, electric generation)	
g. Will any air emission sources named in D.2.f (above), require a NY State Air Registration, Air Facility Permit,	□ Yes □ No
or Federal Clean Air Act Title IV or Title V Permit?	
If Yes:	
i. Is the project site located in an Air quality non-attainment area? (Area routinely or periodically fails to meet	\square Yes \square No
ambient air quality standards for all or some parts of the year)	
ii. In addition to emissions as calculated in the application, the project will generate:	
•Tons/year (short tons) of Carbon Dioxide (CO ₂)	
•Tons/year (short tons) of Nitrous Oxide (N ₂ O)	
•Tons/year (short tons) of Perfluorocarbons (PFCs)	
•Tons/year (short tons) of Sulfur Hexafluoride (SF ₆)	
•Tons/year (short tons) of Carbon Dioxide equivalent of Hydroflourocarbons (HFCs)	
 Tons/year (short tons) of Hazardous Air Pollutants (HAPs) 	

h. Will the proposed action generate or emit methane (included landfills, composting facilities)? If Yes:		□ Yes □ No
i. Estimate methane generation in tons/year (metric):ii. Describe any methane capture, control or elimination me electricity, flaring):	easures included in project design (e.g., combustion to go	enerate heat or
i. Will the proposed action result in the release of air polluta quarry or landfill operations? If Yes: Describe operations and nature of emissions (e.g., die action).		□ Yes □ No
 j. Will the proposed action result in a substantial increase in new demand for transportation facilities or services? If Yes: i. When is the peak traffic expected (Check all that apply): □ Randomly between hours of	: □ Morning □ Evening □ Weekend	□ Yes □ No
 iii. Parking spaces: Existing	g? sting roads, creation of new roads or change in existing available within ½ mile of the proposed site? ortation or accommodations for use of hybrid, electric	Yes No
 k. Will the proposed action (for commercial or industrial profor energy? If Yes: i. Estimate annual electricity demand during operation of the project other): iii. Anticipated sources/suppliers of electricity for the project other): iiii. Will the proposed action require a new, or an upgrade, to 	he proposed action: et (e.g., on-site combustion, on-site renewable, via grid/l	□ Yes □ No ocal utility, or □ Yes □ No
Hours of operation. Answer all items which apply. i. During Construction: Monday - Friday: Saturday: Sunday: Holidays:	 ii. During Operations: Monday - Friday:	

m. Will the proposed action produce noise that will exceed existing ambient noise levels during construction,	□ Yes □ No
operation, or both? If yes:	
i. Provide details including sources, time of day and duration:	
	
<i>ii.</i> Will the proposed action remove existing natural barriers that could act as a noise barrier or screen?	□ Yes □ No
Describe:	
n. Will the proposed action have outdoor lighting? If yes:	□ Yes □ No
i. Describe source(s), location(s), height of fixture(s), direction/aim, and proximity to nearest occupied structures:	
<i>ii.</i> Will proposed action remove existing natural barriers that could act as a light barrier or screen?	□ Yes □ No
Describe:	
o. Does the proposed action have the potential to produce odors for more than one hour per day?	□ Yes □ No
If Yes, describe possible sources, potential frequency and duration of odor emissions, and proximity to nearest	
occupied structures:	
p. Will the proposed action include any bulk storage of petroleum (combined capacity of over 1,100 gallons)	□ Yes □ No
or chemical products 185 gallons in above ground storage or any amount in underground storage?	
If Yes:	
i. Product(s) to be stored	
iii. Generally, describe the proposed storage facilities:	
q. Will the proposed action (commercial, industrial and recreational projects only) use pesticides (i.e., herbicides,	□ Yes □ No
insecticides) during construction or operation?	
If Yes:i. Describe proposed treatment(s):	
ii. Will the proposed action use Integrated Pest Management Practices?	□ Yes □ No
r. Will the proposed action (commercial or industrial projects only) involve or require the management or disposal	□ Yes □ No
of solid waste (excluding hazardous materials)? If Yes:	
<i>i.</i> Describe any solid waste(s) to be generated during construction or operation of the facility:	
• Construction: tons per (unit of time)	
• Operation : tons per (unit of time)	
ii. Describe any proposals for on-site minimization, recycling or reuse of materials to avoid disposal as solid waste:Construction:	
Construction.	
• Operation:	
iii. Proposed disposal methods/facilities for solid waste generated on-site:	
Construction:	
Operation:	

	nanagement facility?	□ Yes □ No
other disposal activities):		
ombustion/thermal treatm	ent. or	
reatment	ioni, or	
cial generation, treatment	, storage, or disposal of hazard	ous □ Yes □ No
generated, handled or ma	naged at facility:	
azardous wastes or constit	tuents:	
	us constituents:	
		□ Yes □ No
wastes which will not be so	ent to a hazardous waste facilit	y:
ential (suburban) Ru		
Current	Acrossa After	Changa
Current Acreage	Acreage After Project Completion	Change (Acres +/-)
		_
		_
		_
		_
		_
		_
		_
		_
	ombustion/thermal treatment	

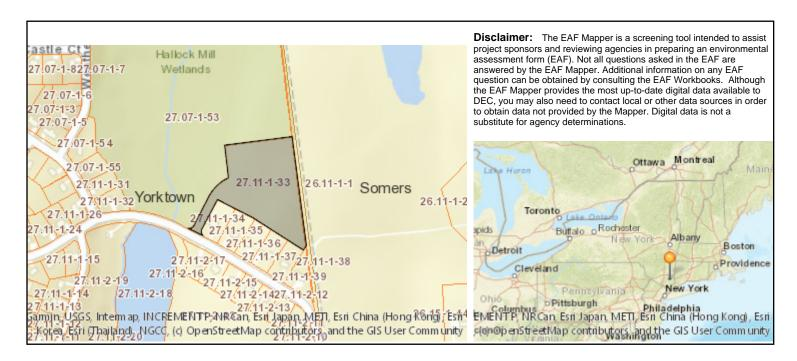
i. If Yes: explain: d. Are there any facilities serving children, the elderly, people with disabilities (e.g., schools, hospitals, licensed day care centers, or group homes) within 1500 feet of the project site? If Yes, i. Identify Facilities:	i. If Yes: explain: d. Are there any facilities serving children, the elderly, people with disabilities (e.g., schools, hospitals, licensed day care centers, or group homes) within 1500 feet of the project site? If Yes: i. Identify Facilities: Does the project site contain an existing dam? if Yes: i. Dimensions of the dam and impoundment: i. Dam height: i. Dam height: i. Dam length: i. Dam length: i. Dam length: ii. Dam serving hazard classification: iii. Provide date and summarize results of last inspection: iii. Provide date and summarize results of last inspection: iii. Provide date and summarize results of last inspection: iii. Provide date and summarize results of last inspection: iii. Describe the location of the project site relative to the boundaries of the solid waste management facility: iii. Describe the location of the project site relative to the boundaries of the solid waste management facility: iii. Describe any development constraints due to the prior solid waste activities: iii. Describe waste(s) handled and waste management activities, including approximate time when activities occurred: iii. Describe waste(s) handled and waste management activities, including approximate time when activities occurred: iii. Describe waste(s) handled and waste management activities, including approximate time when activities occurred: iii. Posteribe waste(s) handled and waste management activities, including approximate time when activities occurred: iii. Posteribe waste(s) handled and waste management activities, including approximate time when activities occurred: iii. Posteribe waste(s) handled and waste management activities, including approximate time when activities occurred: iii. Posteribe waste(s) handled and waste management activities, including approximate time when activities occurred: iii. Is supportion of the site don the NYSDEC Spills Incidents database or Environmental Site or law and provide Database? iii. If site has been subject of RCRA corrective activities, descr		
day care centers, or group homes) within 1500 feet of the project site? If Yes: i. Identify Facilities:	day care centers, or group homes) within 1500 feet of the project site? If Yes, I. Identify Facilities:	c. Is the project site presently used by members of the community for public recreation? i. If Yes: explain:	□ Yes □ No
e. Does the project site contain an existing dam? If Yes: i. Dimensions of the dam and impoundment: • Dam height: • Dam height: • Dam length: • Surface area: • Volume impounded: iii. Drive existing hazard classification: iii. Provide date and summarize results of last inspection: iii. Provide date and summarize results of last inspection: iii. Provide date and summarize results of last inspection: iii. Provide date and summarize results of last inspection: iii. Provide date and summarize results of last inspection: iii. Provide date and summarize results of last inspection: iii. Provide date and summarize results of last inspection: iii. Provide date and summarize results of last inspection: iii. Provide date and summarize results of last inspection: iii. Provide date and summarize results of last inspection: iii. Describe the project site adjoin property which is now, or was at one time, used as a solid waste management facility? iii. Describe the location of the project site relative to the boundaries of the solid waste management facility: iiii. Describe any development constraints due to the prior solid waste activities: iiii. Describe any development constraints due to the prior solid waste activities: iiii. Describe waste(s) handled and waste management activities, including approximate time when activities occurred: iii. Describe waste(s) handled and waste management activities, including approximate time when activities occurred: iii. Describe waste(s) handled and waste management activities, including approximate time when activities occurred: iii. Provide Describe waste(s) handled and waste management activities, including approximate time when activities occurred: iii. If site has been conducted at or adjacent to the proposed site? If Yes: i. Is any portion of the site listed on the NYSDEC Spills Incidents database or Environmental Site on the NYSDEC spills Incidents database or Environmental Site on the NYSDEC spills Incidents database or Environmental Site Remediation d	E. Does the project site contain an existing dam? If Yes: i. Dimensions of the dam and impoundment: • Dam height: • Dam height: • Dam length: • Surface area: • Volume impounded: iii. Dam's existing hazard classification: iii. Provide date and summarize results of last inspection: iii. Provide date and summarize results of last inspection: iii. Has the project site ever been used as a municipal, commercial or industrial solid waste management facility; If Yes: i. Has the project site adjoin property which is now, or was at one time, used as a solid waste management facility? If Yes: i. Has the facility been formally closed? • If yes, cite sources/documentation: iii. Describe the location of the project site relative to the boundaries of the solid waste management facility: iiii. Describe any development constraints due to the prior solid waste activities: g. Have hazardous wastes been generated, treated and/or disposed of at the site, or does the project site adjoin property which is now or was at one time used to commercially treat, store and/or dispose of hazardous waste? If Yes: i. Describe waste(s) handled and waste management activities, including approximate time when activities occurred: h. Potential contamination history. Has there been a reported spill at the proposed project site, or have any remedial actions been conducted at or adjacent to the proposed site? If Yes: i. Is any portion of the site listed on the NYSDEC Spills Incidents database or Environmental Site Remediation database? Check all that apply: Yes = Spills Incidents database Provide DEC ID number(s): No Height and property within 2000 feet of any site in the NYSDEC Environmental Site Remediation database? No Height and property within 2000 feet of any site in the NYSDEC Environmental Site Remediation database? Provide DEC ID number(s):	If Yes,	□ Yes □ No
If Yes: i. Dimensions of the dam and impoundment: • Dam height: • Dam length: • Dam length: • Surface area: • Volume impounded: iii. Provide date and summarize results of last inspection: iiii. Provide date and summarize results of last inspection: iii. Provide date and summarize results of last inspection: iii. Provide date and summarize results of last inspection: iii. Provide date and summarize results of last inspection: iii. Provide date and summarize results of last inspection: iii. Provide date and summarize results of last inspection: iii. Provide date and summarize results of last inspection: iii. Provide date and summarize results of last inspection: iii. Provide date and summarize results of last inspection: iii. Provide date and summarize results of last inspection: iii. Provide date and summarize results of last inspection: iii. Provide date and summarize results of last inspection: iii. Provide date and summarize results of last inspection: iii. Describe the location of the project site relative to the boundaries of the solid waste management facility: iii. Describe any development constraints due to the prior solid waste activities: g. Have hazardous wastes been generated, treated and/or disposed of at the site, or does the project site adjoin property which is now or was at one time used to commercially treat, store and/or dispose of hazardous waste? If Yes: i. Describe waste(s) handled and waste management activities, including approximate time when activities occurred: if Yes: i. Describe waste(s) handled and waste management activities, including approximate time when activities occurred: if Yes: i. Is any portion of the site listed on the NYSDEC Spills Incidents database or Environmental Site. Yes No Remediation database? Check all that apply: Yes = Spills Incidents database Provide DEC ID number(s): Yes No Remediation database? Provide DEC ID number(s): Yes No Remediation database? Provide DEC ID number(s): Yes No Remediation databas	If Yes: i. Dimensions of the dam and impoundment: • Dam height: • Dam length: • Dam length: • Surface area: • Volume impounded: ii. Dam's existing hazard classification: iii. Provide date and summarize results of last inspection: iii. Provide date and summarize results of last inspection: iii. Provide date and summarize results of last inspection: iii. Provide date and summarize results of last inspection: iii. Provide date and summarize results of last inspection: iii. Bas the project site edjoin property which is now, or was at one time, used as a solid waste management facility? iii. Has the facility been formally closed? • If yes, cite sources/documentation: iii. Describe the location of the project site relative to the boundaries of the solid waste management facility: iiii. Describe any development constraints due to the prior solid waste activities: g. Have hazardous wastes been generated, treated and/or disposed of at the site, or does the project site adjoin property which is now or was at one time used to commercially treat, store and/or dispose of hazardous waste? If Yes: i. Describe waste(s) handled and waste management activities, including approximate time when activities occurred: ii. Is any portion of the site listed on the NYSDEC Spills Incidents database or Environmental Site yes – Spills Incidents database Provide DEC ID number(s): yes – Spills Incidents database Neither database ii. If site has been subject of RCRA corrective activities, describe control measures: iii. Is site has been subject of RCRA corrective activities, describe control measures: iii. Is site has been subject of RCRA corrective activities, describe control measures: iii. Is site has been subject of RCRA corrective activities, describe control measures:	t. identify Pacifices.	
If Yes: i. Dimensions of the dam and impoundment: • Dam height: • Dam length: • Dam length: • Surface area: • Volume impounded: iii. Provide date and summarize results of last inspection: iiii. Provide date and summarize results of last inspection: iii. Provide date and summarize results of last inspection: iii. Provide date and summarize results of last inspection: iii. Provide date and summarize results of last inspection: iii. Provide date and summarize results of last inspection: iii. Provide date and summarize results of last inspection: iii. Provide date and summarize results of last inspection: iii. Provide date and summarize results of last inspection: iii. Provide date and summarize results of last inspection: iii. Provide date and summarize results of last inspection: iii. Provide date and summarize results of last inspection: iii. Provide date and summarize results of last inspection: iii. Provide date and summarize results of last inspection: iii. Describe the location of the project site relative to the boundaries of the solid waste management facility: iii. Describe any development constraints due to the prior solid waste activities: g. Have hazardous wastes been generated, treated and/or disposed of at the site, or does the project site adjoin property which is now or was at one time used to commercially treat, store and/or dispose of hazardous waste? If Yes: i. Describe waste(s) handled and waste management activities, including approximate time when activities occurred: if Yes: i. Describe waste(s) handled and waste management activities, including approximate time when activities occurred: if Yes: i. Is any portion of the site listed on the NYSDEC Spills Incidents database or Environmental Site. Yes No Remediation database? Check all that apply: Yes = Spills Incidents database Provide DEC ID number(s): Yes No Remediation database? Provide DEC ID number(s): Yes No Remediation database? Provide DEC ID number(s): Yes No Remediation databas	If Yes: i. Dimensions of the dam and impoundment: • Dam height: • Dam length: • Dam length: • Surface area: • Volume impounded: ii. Dam's existing hazard classification: iii. Provide date and summarize results of last inspection: iii. Provide date and summarize results of last inspection: iii. Provide date and summarize results of last inspection: iii. Provide date and summarize results of last inspection: iii. Provide date and summarize results of last inspection: iii. Bas the project site edjoin property which is now, or was at one time, used as a solid waste management facility? iii. Has the facility been formally closed? • If yes, cite sources/documentation: iii. Describe the location of the project site relative to the boundaries of the solid waste management facility: iiii. Describe any development constraints due to the prior solid waste activities: g. Have hazardous wastes been generated, treated and/or disposed of at the site, or does the project site adjoin property which is now or was at one time used to commercially treat, store and/or dispose of hazardous waste? If Yes: i. Describe waste(s) handled and waste management activities, including approximate time when activities occurred: ii. Is any portion of the site listed on the NYSDEC Spills Incidents database or Environmental Site yes – Spills Incidents database Provide DEC ID number(s): yes – Spills Incidents database Neither database ii. If site has been subject of RCRA corrective activities, describe control measures: iii. Is site has been subject of RCRA corrective activities, describe control measures: iii. Is site has been subject of RCRA corrective activities, describe control measures: iii. Is site has been subject of RCRA corrective activities, describe control measures:		
Dam height:	Dam height:	If Yes:	□ Yes □ No
Dam length: Surface area: Surface a	Dam length: Surface area: Qulume impounded: Qualtons OR acre-feet ii. Dam's existing hazard classification: Qualtons OR acre-feet iii. Provide date and summarize results of last inspection: iii. Provide date and summarize results of last inspection: iii. Provide date and summarize results of last inspection: iii. Provide date and summarize results of last inspection: iii. Has the project site ever been used as a municipal, commercial or industrial solid waste management facility? If Yes: i. Has the facility been formally closed? If Yes: I. Has the facility been formally closed? If yes, cite sources/documentation: Iii. Describe the location of the project site relative to the boundaries of the solid waste management facility: Iii. Describe any development constraints due to the prior solid waste activities: Qualty Have hazardous wastes been generated, treated and/or disposed of at the site, or does the project site adjoin property which is now or was at one time used to commercially treat, store and/or dispose of hazardous waste? If Yes: I. Describe waste(s) handled and waste management activities, including approximate time when activities occurred: In Potential contamination history. Has there been a reported spill at the proposed project site, or have any remedial actions been conducted at or adjacent to the proposed site? If Yes: I. Is any portion of the site listed on the NYSDEC Spills Incidents database or Environmental Site Remediation database? Check all that apply: Yes = Spills Incidents database Provide DEC ID number(s): Neither database It Is site has been subject of RCRA corrective activities, describe control measures: III. Is the project within 2000 feet of any site in the NYSDEC Environmental Site Remediation database? Yes = No fity, provide DEC ID number(s):	•	
Surface area:	Surface area:	· · · · · · · · · · · · · · · · · · ·	
• Volume impounded: gallons OR acre-feet ii. Dam's existing hazard classification: iii. Provide date and summarize results of last inspection: iii. Provide date and summarize results of last inspection: iii. Provide date and summarize results of last inspection: iii. Has the project site ever been used as a municipal, commercial or industrial solid waste management facility? If Yes: i. Has the project site adjoin property which is now, or was at one time, used as a solid waste management facility? If Yes: i. Has the facility been formally closed? • If yes, cite sources/documentation: ii. Describe the location of the project site relative to the boundaries of the solid waste management facility: iii. Describe any development constraints due to the prior solid waste activities: iii. Describe any development constraints due to the prior solid waste activities: iii. Describe any development constraints due to the prior solid waste activities: iii. Describe waste(s) handled and waste one time used to commercially treat, store and/or dispose of hazardous waste? If Yes: i. Describe waste(s) handled and waste management activities, including approximate time when activities occurred: iii. Describe waste(s) handled and waste management activities, including approximate time when activities occurred: If Yes: i. Is any portion of the site listed on the NYSDEC Spills Incidents database or Environmental Site	Volume impounded:		
ii. Dam's existing hazard classification: iii. Provide date and summarize results of last inspection: F. Has the project site ever been used as a municipal, commercial or industrial solid waste management facility? F. Has the project site adjoin property which is now, or was at one time, used as a solid waste management facility? F. Has the facility been formally closed?	ii. Dam's existing hazard classification: iii. Provide date and summarize results of last inspection: iii. Provide date and summarize results of last inspection: iii. Provide date and summarize results of last inspection: iii. Has the project site ever been used as a municipal, commercial or industrial solid waste management facility? if Yes: i. Has the project site adjoin property which is now, or was at one time, used as a solid waste management facility? if Yes: i. Has the facility been formally closed? • If yes, cite sources/documentation: iii. Describe the location of the project site relative to the boundaries of the solid waste management facility: iiii. Describe any development constraints due to the prior solid waste activities: g. Have hazardous wastes been generated, treated and/or disposed of at the site, or does the project site adjoin property which is now or was at one time used to commercially treat, store and/or dispose of hazardous waste? If Yes: i. Describe waste(s) handled and waste management activities, including approximate time when activities occurred: if Yes: i. Is any portion of the site listed on the NYSDEC Spills Incidents database or Environmental Site remediation database? Check all that apply: Yes = Spills Incidents database Provide DEC ID number(s): Neither database ii. If site has been subject of RCRA corrective activities, describe control measures: iii. Is the project within 2000 feet of any site in the NYSDEC Environmental Site Remediation database? Yes = No If yes, provide DEC ID number(s):		
iii. Provide date and summarize results of last inspection: F. Has the project site ever been used as a municipal, commercial or industrial solid waste management facility, or does the project site adjoin property which is now, or was at one time, used as a solid waste management facility? If Yes:	iii. Provide date and summarize results of last inspection: Last the project site ever been used as a municipal, commercial or industrial solid waste management facility, or does the project site adjoin property which is now, or was at one time, used as a solid waste management facility? If Yes:	·	
f. Has the project site ever been used as a municipal, commercial or industrial solid waste management facility, or does the project site adjoin property which is now, or was at one time, used as a solid waste management facility? If Yes: i. Has the facility been formally closed? • If yes, cite sources/documentation: ii. Describe the location of the project site relative to the boundaries of the solid waste management facility: iii. Describe any development constraints due to the prior solid waste activities: g. Have hazardous wastes been generated, treated and/or disposed of at the site, or does the project site adjoin property which is now or was at one time used to commercially treat, store and/or dispose of hazardous waste? If Yes: i. Describe waste(s) handled and waste management activities, including approximate time when activities occurred: h. Potential contamination history. Has there been a reported spill at the proposed project site, or have any remedial actions been conducted at or adjacent to the proposed site? If Yes: i. Is any portion of the site listed on the NYSDEC Spills Incidents database or Environmental Site Provide DEC ID number(s): No Remediation database? Check all that apply: Yes = Spills Incidents database Provide DEC ID number(s): No Remediation database? Provide DEC ID number(s): If site has been subject of RCRA corrective activities, describe control measures:	f. Has the project site ever been used as a municipal, commercial or industrial solid waste management facility, or does the project site adjoin property which is now, or was at one time, used as a solid waste management facility? If Yes: i. Has the facility been formally closed? If yes, cite sources/documentation: iii. Describe the location of the project site relative to the boundaries of the solid waste management facility: iii. Describe any development constraints due to the prior solid waste activities: g. Have hazardous wastes been generated, treated and/or disposed of at the site, or does the project site adjoin property which is now or was at one time used to commercially treat, store and/or dispose of hazardous waste? If Yes: i. Describe waste(s) handled and waste management activities, including approximate time when activities occurred: h. Potential contamination history. Has there been a reported spill at the proposed project site, or have any remedial actions been conducted at or adjacent to the proposed site? If Yes: i. Is any portion of the site listed on the NYSDEC Spills Incidents database or Environmental Site Provide DEC ID number(s): Provide DEC ID number(s): No Remediation database? If Site has been subject of RCRA corrective activities, describe control measures: iii. Is the project within 2000 feet of any site in the NYSDEC Environmental Site Remediation database? Provide DEC ID number(s):		
or does the project site adjoin property which is now, or was at one time, used as a solid waste management facility? If Yes: i. Has the facility been formally closed? • If yes, cite sources/documentation: ii. Describe the location of the project site relative to the boundaries of the solid waste management facility: iii. Describe any development constraints due to the prior solid waste activities: g. Have hazardous wastes been generated, treated and/or disposed of at the site, or does the project site adjoin property which is now or was at one time used to commercially treat, store and/or dispose of hazardous waste? If Yes: i. Describe waste(s) handled and waste management activities, including approximate time when activities occurred: i. Describe waste(s) handled and waste management activities, including approximate time when activities occurred: i. Describe waste(s) handled and waste management activities, including approximate time when activities occurred: i. Describe waste(s) handled and waste management activities, including approximate time when activities occurred: i. Describe waste(s) handled and waste management activities, including approximate time when activities occurred: i. Describe waste(s) handled and waste management activities, including approximate time when activities occurred: i. Is any portion of the site listed on the NYSDEC Spills Incidents database or Environmental Site	or does the project site adjoin property which is now, or was at one time, used as a solid waste management facility? If Yes: i. Has the facility been formally closed? • If yes, cite sources/documentation: ii. Describe the location of the project site relative to the boundaries of the solid waste management facility: iii. Describe any development constraints due to the prior solid waste activities: g. Have hazardous wastes been generated, treated and/or disposed of at the site, or does the project site adjoin property which is now or was at one time used to commercially treat, store and/or dispose of hazardous waste? If Yes: i. Describe waste(s) handled and waste management activities, including approximate time when activities occurred: ii. Describe waste(s) handled and waste management activities, including approximate time when activities occurred: iii. Is any portion of the site listed on the NYSDEC Spills Incidents database or Environmental Site		
or does the project site adjoin property which is now, or was at one time, used as a solid waste management facility? If Yes: i. Has the facility been formally closed? • If yes, cite sources/documentation: ii. Describe the location of the project site relative to the boundaries of the solid waste management facility: iii. Describe any development constraints due to the prior solid waste activities: g. Have hazardous wastes been generated, treated and/or disposed of at the site, or does the project site adjoin property which is now or was at one time used to commercially treat, store and/or dispose of hazardous waste? If Yes: i. Describe waste(s) handled and waste management activities, including approximate time when activities occurred: i. Describe waste(s) handled and waste management activities, including approximate time when activities occurred: i. Describe waste(s) handled and waste management activities, including approximate time when activities occurred: i. Describe waste(s) handled and waste management activities, including approximate time when activities occurred: i. Describe waste(s) handled and waste management activities, including approximate time when activities occurred: i. Describe waste(s) handled and waste management activities, including approximate time when activities occurred: i. Is any portion of the site listed on the NYSDEC Spills Incidents database or Environmental Site	or does the project site adjoin property which is now, or was at one time, used as a solid waste management facility? If Yes: i. Has the facility been formally closed? • If yes, cite sources/documentation: ii. Describe the location of the project site relative to the boundaries of the solid waste management facility: iii. Describe any development constraints due to the prior solid waste activities: g. Have hazardous wastes been generated, treated and/or disposed of at the site, or does the project site adjoin property which is now or was at one time used to commercially treat, store and/or dispose of hazardous waste? If Yes: i. Describe waste(s) handled and waste management activities, including approximate time when activities occurred: ii. Describe waste(s) handled and waste management activities, including approximate time when activities occurred: iii. Is any portion of the site listed on the NYSDEC Spills Incidents database or Environmental Site		
i. Has the facility been formally closed? If yes, cite sources/documentation: ii. Describe the location of the project site relative to the boundaries of the solid waste management facility: iii. Describe any development constraints due to the prior solid waste activities: iii. Describe any development constraints due to the prior solid waste activities: g. Have hazardous wastes been generated, treated and/or disposed of at the site, or does the project site adjoin property which is now or was at one time used to commercially treat, store and/or dispose of hazardous waste? If Yes: i. Describe waste(s) handled and waste management activities, including approximate time when activities occurred: ii. Describe waste(s) handled and waste management activities, including approximate time when activities occurred: ii. Petential contamination history. Has there been a reported spill at the proposed project site, or have any remedial actions been conducted at or adjacent to the proposed site? If Yes: i. Is any portion of the site listed on the NYSDEC Spills Incidents database or Environmental Site Provide DEC ID number(s): Yes — No Remediation database? Check all that apply: Yes — Environmental Site Remediation database Provide DEC ID number(s): Neither database ii. If site has been subject of RCRA corrective activities, describe control measures: iii. Is the project within 2000 feet of any site in the NYSDEC Environmental Site Remediation database? PYes □ No If yes, provide DEC ID number(s):	i. Has the facility been formally closed? If yes, cite sources/documentation: ii. Describe the location of the project site relative to the boundaries of the solid waste management facility: iii. Describe any development constraints due to the prior solid waste activities: iii. Describe any development constraints due to the prior solid waste activities: g. Have hazardous wastes been generated, treated and/or disposed of at the site, or does the project site adjoin property which is now or was at one time used to commercially treat, store and/or dispose of hazardous waste? If Yes: i. Describe waste(s) handled and waste management activities, including approximate time when activities occurred: ii. Describe waste(s) handled and waste management activities, including approximate time when activities occurred: ii. Potential contamination history. Has there been a reported spill at the proposed project site, or have any remedial actions been conducted at or adjacent to the proposed site? If Yes: i. Is any portion of the site listed on the NYSDEC Spills Incidents database or Environmental Site Remediation database? Check all that apply: Yes – Spills Incidents database Provide DEC ID number(s): Neither database Remediation database Neither database ii. If site has been subject of RCRA corrective activities, describe control measures: iii. Is the project within 2000 feet of any site in the NYSDEC Environmental Site Remediation database? Yes No If yes, provide DEC ID number(s):	or does the project site adjoin property which is now, or was at one time, used as a solid waste management facil	
• If yes, cite sources/documentation: ii. Describe the location of the project site relative to the boundaries of the solid waste management facility: iii. Describe any development constraints due to the prior solid waste activities: g. Have hazardous wastes been generated, treated and/or disposed of at the site, or does the project site adjoin property which is now or was at one time used to commercially treat, store and/or dispose of hazardous waste? If Yes: i. Describe waste(s) handled and waste management activities, including approximate time when activities occurred: If Yes: i. Describe waste(s) handled and waste management activities, including approximate time when activities occurred: If Yes: i. Is any portion of the site listed on the NYSDEC Spills Incidents database or Environmental Site Remediation database? Check all that apply: Yes – Spills Incidents database Provide DEC ID number(s): Neither database Rit if site has been subject of RCRA corrective activities, describe control measures: iii. Is the project within 2000 feet of any site in the NYSDEC Environmental Site Remediation database? Yes ¬ No Remediation database? Yes ¬ No Remediation database? Yes ¬ Spills Incidents database? Yes ¬ No Remediation database?	• If yes, cite sources/documentation: ii. Describe the location of the project site relative to the boundaries of the solid waste management facility: iii. Describe any development constraints due to the prior solid waste activities: g. Have hazardous wastes been generated, treated and/or disposed of at the site, or does the project site adjoin property which is now or was at one time used to commercially treat, store and/or dispose of hazardous waste? If Yes: i. Describe waste(s) handled and waste management activities, including approximate time when activities occurred: If Yes: i. Describe waste(s) handled and waste management activities, including approximate time when activities occurred: If Yes: i. Is any portion of the site listed on the NYSDEC Spills Incidents database or Environmental Site Remediation database? Check all that apply: Yes – Spills Incidents database Provide DEC ID number(s): Neither database Rit Is its has been subject of RCRA corrective activities, describe control measures: iii. Is the project within 2000 feet of any site in the NYSDEC Environmental Site Remediation database? Yes ¬ No Remediation database? Yes ¬ Spills Remediation database? Yes ¬ Spills Remediation database? Yes ¬ No Remediation database? Yes ¬ Provide DEC ID number(s): Yes ¬ No Remediation database?		□ Yes □ No
iii. Describe the location of the project site relative to the boundaries of the solid waste management facility: iii. Describe any development constraints due to the prior solid waste activities: g. Have hazardous wastes been generated, treated and/or disposed of at the site, or does the project site adjoin property which is now or was at one time used to commercially treat, store and/or dispose of hazardous waste? If Yes: i. Describe waste(s) handled and waste management activities, including approximate time when activities occurred: h. Potential contamination history. Has there been a reported spill at the proposed project site, or have any remedial actions been conducted at or adjacent to the proposed site? If Yes: i. Is any portion of the site listed on the NYSDEC Spills Incidents database or Environmental Site	iii. Describe the location of the project site relative to the boundaries of the solid waste management facility: iii. Describe any development constraints due to the prior solid waste activities: g. Have hazardous wastes been generated, treated and/or disposed of at the site, or does the project site adjoin property which is now or was at one time used to commercially treat, store and/or dispose of hazardous waste? If Yes: i. Describe waste(s) handled and waste management activities, including approximate time when activities occurred: h. Potential contamination history. Has there been a reported spill at the proposed project site, or have any remedial actions been conducted at or adjacent to the proposed site? If Yes: i. Is any portion of the site listed on the NYSDEC Spills Incidents database or Environmental Site Remediation database? Check all that apply: Yes – Spills Incidents database Provide DEC ID number(s): Neither database Neither database iii. If site has been subject of RCRA corrective activities, describe control measures: iii. Is the project within 2000 feet of any site in the NYSDEC Environmental Site Remediation database? Yes ¬ No If yes, provide DEC ID number(s):	·	= 105 = 110
iii. Describe any development constraints due to the prior solid waste activities: g. Have hazardous wastes been generated, treated and/or disposed of at the site, or does the project site adjoin property which is now or was at one time used to commercially treat, store and/or dispose of hazardous waste? If Yes: i. Describe waste(s) handled and waste management activities, including approximate time when activities occurred: h. Potential contamination history. Has there been a reported spill at the proposed project site, or have any remedial actions been conducted at or adjacent to the proposed site? If Yes: i. Is any portion of the site listed on the NYSDEC Spills Incidents database or Environmental Site Provide DEC ID number(s): Yes - Spills Incidents database Provide DEC ID number(s): Neither database iii. If site has been subject of RCRA corrective activities, describe control measures: iii. Is the project within 2000 feet of any site in the NYSDEC Environmental Site Remediation database? Yes No If yes, provide DEC ID number(s):	iii. Describe any development constraints due to the prior solid waste activities: g. Have hazardous wastes been generated, treated and/or disposed of at the site, or does the project site adjoin property which is now or was at one time used to commercially treat, store and/or dispose of hazardous waste? If Yes: i. Describe waste(s) handled and waste management activities, including approximate time when activities occurred: h. Potential contamination history. Has there been a reported spill at the proposed project site, or have any remedial actions been conducted at or adjacent to the proposed site? If Yes: i. Is any portion of the site listed on the NYSDEC Spills Incidents database or Environmental Site Provide DEC ID number(s): Yes – Spills Incidents database Provide DEC ID number(s): Neither database iii. If site has been subject of RCRA corrective activities, describe control measures: iii. Is the project within 2000 feet of any site in the NYSDEC Environmental Site Remediation database? Yes – No If yes, provide DEC ID number(s):	·	
g. Have hazardous wastes been generated, treated and/or disposed of at the site, or does the project site adjoin property which is now or was at one time used to commercially treat, store and/or dispose of hazardous waste? If Yes: i. Describe waste(s) handled and waste management activities, including approximate time when activities occurred: h. Potential contamination history. Has there been a reported spill at the proposed project site, or have any remedial actions been conducted at or adjacent to the proposed site? If Yes: i. Is any portion of the site listed on the NYSDEC Spills Incidents database or Environmental Site	g. Have hazardous wastes been generated, treated and/or disposed of at the site, or does the project site adjoin property which is now or was at one time used to commercially treat, store and/or dispose of hazardous waste? If Yes: i. Describe waste(s) handled and waste management activities, including approximate time when activities occurred: h. Potential contamination history. Has there been a reported spill at the proposed project site, or have any remedial actions been conducted at or adjacent to the proposed site? If Yes: i. Is any portion of the site listed on the NYSDEC Spills Incidents database or Environmental Site	u. Describe the location of the project site relative to the boundaries of the solid waste management facility.	
g. Have hazardous wastes been generated, treated and/or disposed of at the site, or does the project site adjoin property which is now or was at one time used to commercially treat, store and/or dispose of hazardous waste? If Yes: i. Describe waste(s) handled and waste management activities, including approximate time when activities occurred: h. Potential contamination history. Has there been a reported spill at the proposed project site, or have any remedial actions been conducted at or adjacent to the proposed site? If Yes: i. Is any portion of the site listed on the NYSDEC Spills Incidents database or Environmental Site	g. Have hazardous wastes been generated, treated and/or disposed of at the site, or does the project site adjoin property which is now or was at one time used to commercially treat, store and/or dispose of hazardous waste? If Yes: i. Describe waste(s) handled and waste management activities, including approximate time when activities occurred: h. Potential contamination history. Has there been a reported spill at the proposed project site, or have any remedial actions been conducted at or adjacent to the proposed site? If Yes: i. Is any portion of the site listed on the NYSDEC Spills Incidents database or Environmental Site	iii. Describe any development constraints due to the prior solid waste activities:	
property which is now or was at one time used to commercially treat, store and/or dispose of hazardous waste? If Yes: i. Describe waste(s) handled and waste management activities, including approximate time when activities occurred: h. Potential contamination history. Has there been a reported spill at the proposed project site, or have any remedial actions been conducted at or adjacent to the proposed site? If Yes: i. Is any portion of the site listed on the NYSDEC Spills Incidents database or Environmental Site	property which is now or was at one time used to commercially treat, store and/or dispose of hazardous waste? If Yes: i. Describe waste(s) handled and waste management activities, including approximate time when activities occurred: h. Potential contamination history. Has there been a reported spill at the proposed project site, or have any remedial actions been conducted at or adjacent to the proposed site? If Yes: i. Is any portion of the site listed on the NYSDEC Spills Incidents database or Environmental Site		
i. Describe waste(s) handled and waste management activities, including approximate time when activities occurred: h. Potential contamination history. Has there been a reported spill at the proposed project site, or have any remedial actions been conducted at or adjacent to the proposed site? If Yes: i. Is any portion of the site listed on the NYSDEC Spills Incidents database or Environmental Site Provide DEC ID number(s): Yes - Spills Incidents database Provide DEC ID number(s): Yes - Environmental Site Remediation database Provide DEC ID number(s): Neither database	i. Describe waste(s) handled and waste management activities, including approximate time when activities occurred: h. Potential contamination history. Has there been a reported spill at the proposed project site, or have any remedial actions been conducted at or adjacent to the proposed site? If Yes: i. Is any portion of the site listed on the NYSDEC Spills Incidents database or Environmental Site Provide DEC ID number(s): Yes - Spills Incidents database Provide DEC ID number(s): Yes - Environmental Site Remediation database Provide DEC ID number(s): Neither database		□ Yes □ No
remedial actions been conducted at or adjacent to the proposed site? If Yes: i. Is any portion of the site listed on the NYSDEC Spills Incidents database or Environmental Site Remediation database? Check all that apply: Yes – Spills Incidents database Provide DEC ID number(s): Yes – Environmental Site Remediation database Neither database ii. If site has been subject of RCRA corrective activities, describe control measures: iii. Is the project within 2000 feet of any site in the NYSDEC Environmental Site Remediation database? Yes □ No Yes □ No Yes □ No Yes □ No	remedial actions been conducted at or adjacent to the proposed site? If Yes: i. Is any portion of the site listed on the NYSDEC Spills Incidents database or Environmental Site Remediation database? Check all that apply: Yes – Spills Incidents database Provide DEC ID number(s): Yes – Environmental Site Remediation database Neither database ii. If site has been subject of RCRA corrective activities, describe control measures: iii. Is the project within 2000 feet of any site in the NYSDEC Environmental Site Remediation database? Yes □ No Yes □ No Yes □ No Yes □ No		ed:
remedial actions been conducted at or adjacent to the proposed site? If Yes: i. Is any portion of the site listed on the NYSDEC Spills Incidents database or Environmental Site Remediation database? Check all that apply: Yes – Spills Incidents database Provide DEC ID number(s): Yes – Environmental Site Remediation database Neither database ii. If site has been subject of RCRA corrective activities, describe control measures: iii. Is the project within 2000 feet of any site in the NYSDEC Environmental Site Remediation database? Yes □ No Yes □ No Yes □ No Yes □ No	remedial actions been conducted at or adjacent to the proposed site? If Yes: i. Is any portion of the site listed on the NYSDEC Spills Incidents database or Environmental Site Remediation database? Check all that apply: Yes – Spills Incidents database Provide DEC ID number(s): Yes – Environmental Site Remediation database Neither database ii. If site has been subject of RCRA corrective activities, describe control measures: iii. Is the project within 2000 feet of any site in the NYSDEC Environmental Site Remediation database? Yes □ No Yes □ No Yes □ No Yes □ No		
i. Is any portion of the site listed on the NYSDEC Spills Incidents database or Environmental Site ☐ Yes ☐ No Remediation database? Check all that apply: ☐ Yes – Spills Incidents database ☐ Provide DEC ID number(s): ☐ Yes – Environmental Site Remediation database ☐ Provide DEC ID number(s): ☐ Neither database ☐ Neither database ☐ If site has been subject of RCRA corrective activities, describe control measures: ☐ Yes ☐ No If yes, provide DEC ID number(s): ☐ Yes ☐ No If yes, provide DEC ID number(s): ☐ Yes ☐ No	i. Is any portion of the site listed on the NYSDEC Spills Incidents database or Environmental Site ☐ Yes ☐ No Remediation database? Check all that apply: ☐ Yes — Spills Incidents database ☐ Provide DEC ID number(s): ☐ Yes — Environmental Site Remediation database ☐ Provide DEC ID number(s): ☐ Neither database ☐ Neither database ☐ If site has been subject of RCRA corrective activities, describe control measures: ☐ Yes ☐ No If yes, provide DEC ID number(s): ☐ Yes ☐ No If yes, provide DEC ID number(s): ☐ Yes ☐ No		□ Yes □ No
□ Yes - Spills Incidents database □ Yes - Environmental Site Remediation database □ Neither database ii. If site has been subject of RCRA corrective activities, describe control measures: iii. Is the project within 2000 feet of any site in the NYSDEC Environmental Site Remediation database? □ Yes □ No If yes, provide DEC ID number(s):	□ Yes – Spills Incidents database □ Yes – Environmental Site Remediation database □ Neither database ii. If site has been subject of RCRA corrective activities, describe control measures: iii. Is the project within 2000 feet of any site in the NYSDEC Environmental Site Remediation database? □ Yes □ No If yes, provide DEC ID number(s):	i. Is any portion of the site listed on the NYSDEC Spills Incidents database or Environmental Site	□ Yes □ No
□ Yes − Environmental Site Remediation database □ Neither database ii. If site has been subject of RCRA corrective activities, describe control measures: iii. Is the project within 2000 feet of any site in the NYSDEC Environmental Site Remediation database? □ Yes □ No If yes, provide DEC ID number(s):	□ Yes − Environmental Site Remediation database □ Neither database ii. If site has been subject of RCRA corrective activities, describe control measures: iii. Is the project within 2000 feet of any site in the NYSDEC Environmental Site Remediation database? □ Yes □ No If yes, provide DEC ID number(s):	□ Yes – Spills Incidents database Provide DEC ID number(s):	
iii. Is the project within 2000 feet of any site in the NYSDEC Environmental Site Remediation database? ☐ Yes ☐ No If yes, provide DEC ID number(s):	iii. Is the project within 2000 feet of any site in the NYSDEC Environmental Site Remediation database? ☐ Yes ☐ No If yes, provide DEC ID number(s):	☐ Yes – Environmental Site Remediation database Provide DEC ID number(s):	
If yes, provide DEC ID number(s):	If yes, provide DEC ID number(s):	ii. If site has been subject of RCRA corrective activities, describe control measures:	
			□ Yes □ No

v. Is the project site subject to an institutional control limiting property uses?		□ Yes □ No
If yes, DEC site ID number:		
Describe the type of institutional control (e.g., deed restriction or easement):		
 Describe any use limitations: Describe any engineering controls: 		
 Will the project affect the institutional or engineering controls in place? 		□ Yes □ No
• Explain:		
<u> </u>		
E.2. Natural Resources On or Near Project Site	USDA soils map a	
a. What is the average depth to bedrock on the project site?	feet to densic material (pe	er USDA soil report)
b. Are there bedrock outcroppings on the project site? If Yes, what proportion of the site is comprised of bedrock outcroppings?	%	□ Yes □ No
c. Predominant soil type(s) present on project site:	%	
	0/	
d. What is the average depth to the water table on the project site? Average:	feet	
e. Drainage status of project site soils: Well Drained: " % of site		
□ Moderately Well Drained:% of site		
□ Poorly Drained% of site		
f. Approximate proportion of proposed action site with slopes: □ 0-10%: □ 10-15%:	% of site	
□ 10-15%: □ 15% or greater:	% of site % of site	
g. Are there any unique geologic features on the project site?		□ Yes □ No
If Yes, describe:		
h. Surface water features.		
i. Does any portion of the project site contain wetlands or other waterbodies (including s ponds or lakes)?	treams, rivers,	□ Yes □ No
ii. Do any wetlands or other waterbodies adjoin the project site? See attached Federal we		□ Yes □ No
If Yes to either i or ii , continue. If No, skip to E.2.1.		- 77 - 77
<i>iii.</i> Are any of the wetlands or waterbodies within or adjoining the project site regulated by state or local agency?	by any federal,	□ Yes □ No
<i>iv.</i> For each identified regulated wetland and waterbody on the project site, provide the fo	ollowing information:	
Streams: Name		·
Lakes or Ponds: Name	Classification	
Wetlands: NameWetland No. (if regulated by DEC)	Approximate Size	
v. Are any of the above water bodies listed in the most recent compilation of NYS water	quality-impaired	□ Yes □ No
waterbodies?	4	
If yes, name of impaired water body/bodies and basis for listing as impaired:		
i. Is the project site in a designated Floodway?		□ Yes □ No
j. Is the project site in the 100-year Floodplain?		□ Yes □ No
k. Is the project site in the 500-year Floodplain?		□ Yes □ No
1. Is the project site located over, or immediately adjoining, a primary, principal or sole so	ource aquifer?	□ Yes □ No
If Yes: i. Name of aquifer:		
o. uqu		

m. Identify the predominant wildlife species that occupy or use the project site:	
n. Does the project site contain a designated significant natural community? If Yes: i. Describe the habitat/community (composition, function, and basis for designation):	□ Yes □ No
ii. Source(s) of description or evaluation:	
iii. Extent of community/habitat:	
• Currently: acres	
Following completion of project as proposed: acres	
• Gain or loss (indicate + or -): acres	
 o. Does project site contain any species of plant or animal that is listed by the federal government or NYS as endangered or threatened, or does it contain any areas identified as habitat for an endangered or threatened specific species and listing (endangered or threatened): i. Species and listing (endangered or threatened): 	
p. Does the project site contain any species of plant or animal that is listed by NYS as rare, or as a species of special concern?	□ Yes □ No
If Yes: i. Species and listing:	
q. Is the project site or adjoining area currently used for hunting, trapping, fishing or shell fishing? If yes, give a brief description of how the proposed action may affect that use:	□ Yes □ No
E.3. Designated Public Resources On or Near Project Site	
a. Is the project site, or any portion of it, located in a designated agricultural district certified pursuant to Agriculture and Markets Law, Article 25-AA, Section 303 and 304? If Yes, provide county plus district name/number:	□ Yes □ No
b. Are agricultural lands consisting of highly productive soils present? i. If Yes: acreage(s) on project site? ii. Source(s) of soil rating(s):	□ Yes □ No
The second secon	
 c. Does the project site contain all or part of, or is it substantially contiguous to, a registered National Natural Landmark? If Yes: i. Nature of the natural landmark: □ Biological Community □ Geological Feature 	□ Yes □ No
ii. Provide brief description of landmark, including values behind designation and approximate size/extent:	
d. Is the project site located in or does it adjoin a state listed Critical Environmental Area? If Yes: i. CEA name:	□ Yes □ No
ii. Basis for designation:	

e. Does the project site contain, or is it substantially contiguous to, a which is listed on the National or State Register of Historic Places Office of Parks, Recreation and Historic Preservation to be eligibl If Yes:	, or that has been determined by the Commission of the State Register of Historic Pla	
i. Nature of historic/archaeological resource: ☐ Archaeological S. ii. Name:	te	
ii. Name:iii. Brief description of attributes on which listing is based:		
f. Is the project site, or any portion of it, located in or adjacent to an archaeological sites on the NY State Historic Preservation Office		□ Yes □ No D CRIS map attached.
g. Have additional archaeological or historic site(s) or resources bee If Yes:		□ Yes □ No
i. Describe possible resource(s):ii. Basis for identification:		
h. Is the project site within fives miles of any officially designated a scenic or aesthetic resource? If Yes:	nd publicly accessible federal, state, or local	□ Yes □ No
i. Identify resource:ii. Nature of, or basis for, designation (e.g., established highway ov		scenic byway,
etc.):	_ miles.	
i. Is the project site located within a designated river corridor under Program 6 NYCRR 666?If Yes:		□ Yes □ No
i. Identify the name of the river and its designation:ii. Is the activity consistent with development restrictions contained		□ Yes □ No
F. Additional Information Attach any additional information which may be needed to clarify If you have identified any adverse impacts which could be associate measures which you propose to avoid or minimize them.		pacts plus any
G. Verification I certify that the information provided is true to the best of my kno	wledge.	
Applicant/Sponsor Name	Date	
Signature_ ##	Title	
Matthew W. Allen, RLA	Saratoga Associates Landscape Architects, Architects, Enginee	rs and Planners, P.C.

EAF Mapper Summary Report



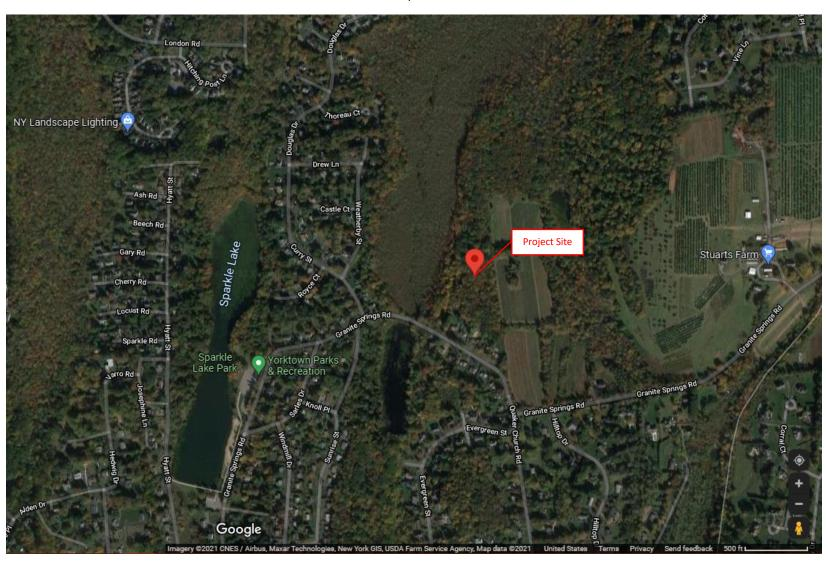
B.i.i [Coastal or Waterfront Area]	No
B.i.ii [Local Waterfront Revitalization Area]	No
C.2.b. [Special Planning District]	Yes - Digital mapping data are not available for all Special Planning Districts. Refer to EAF Workbook.
C.2.b. [Special Planning District - Name]	NYC Watershed Boundary
E.1.h [DEC Spills or Remediation Site - Potential Contamination History]	Digital mapping data are not available or are incomplete. Refer to EAF Workbook.
E.1.h.i [DEC Spills or Remediation Site - Listed]	Digital mapping data are not available or are incomplete. Refer to EAF Workbook.
E.1.h.i [DEC Spills or Remediation Site - Environmental Site Remediation Database]	Digital mapping data are not available or are incomplete. Refer to EAF Workbook.
E.1.h.iii [Within 2,000' of DEC Remediation Site]	No
E.2.g [Unique Geologic Features]	No
E.2.h.i [Surface Water Features]	Yes
E.2.h.ii [Surface Water Features]	Yes
E.2.h.iii [Surface Water Features]	Yes - Digital mapping information on local and federal wetlands and waterbodies is known to be incomplete. Refer to EAF Workbook.
E.2.h.iv [Surface Water Features - Wetlands Name]	Federal Waters, NYS Wetland
E.2.h.iv [Surface Water Features - Wetlands Size]	NYS Wetland (in acres):157.1
E.2.h.iv [Surface Water Features - DEC Wetlands Number]	A-13
E.2.h.v [Impaired Water Bodies]	No
E.2.i. [Floodway]	No

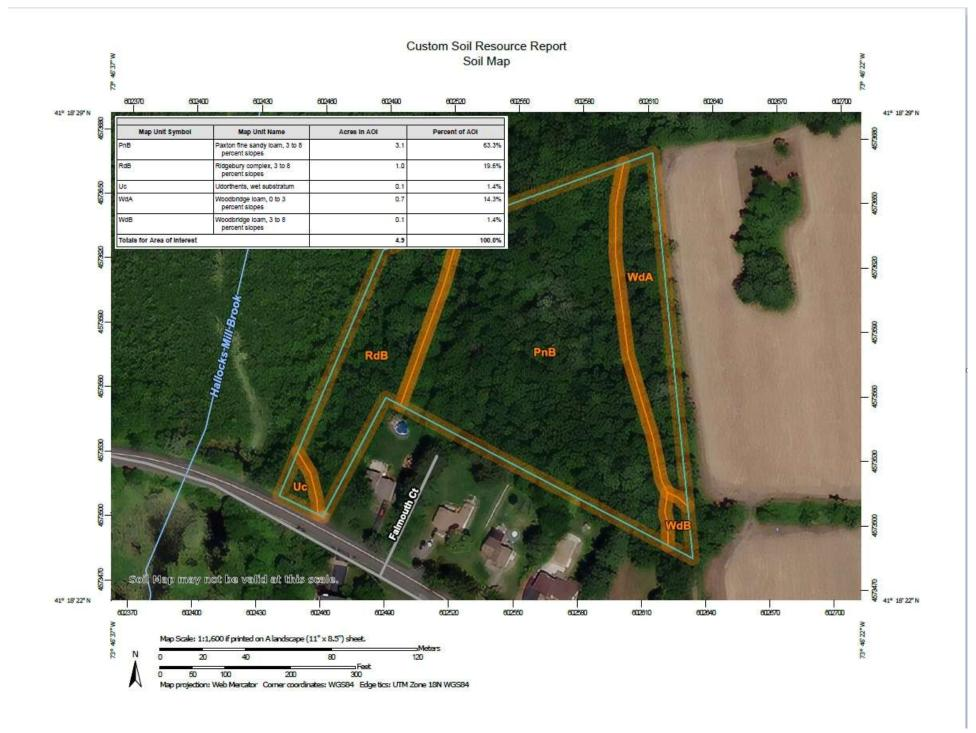
E.2.j. [100 Year Floodplain]	No
E.2.k. [500 Year Floodplain]	No
E.2.I. [Aquifers]	Yes
E.2.I. [Aquifer Names]	Principal Aquifer
E.2.n. [Natural Communities]	No
E.2.o. [Endangered or Threatened Species]	No
E.2.p. [Rare Plants or Animals]	No
E.3.a. [Agricultural District]	Yes
E.3.a. [Agricultural District]	WEST001
E.3.c. [National Natural Landmark]	No
E.3.d [Critical Environmental Area]	No
E.3.e. [National or State Register of Historic Places or State Eligible Sites]	Digital mapping data are not available or are incomplete. Refer to EAF Workbook.
E.3.f. [Archeological Sites]	No
E.3.i. [Designated River Corridor]	No

Homeland Towers: NY578 –Project Location Map Granite Springs Road, Yorktown Heights, NY 10598

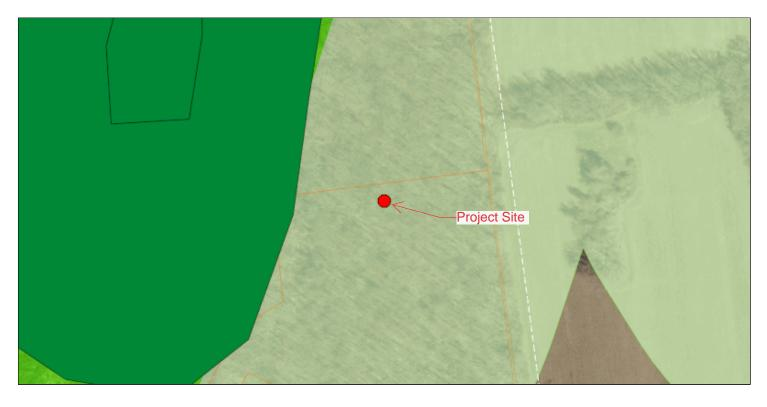
Parcel # 27.11-1-33, Town of Yorktown, Westchester County, NY

41.307607°, -73.774727°





Environmental Resource Mapper



The coordinates of the point you clicked on are:

UTM 18 Easting: 602556.3301497151 **Northing:** 4573636.729085875

Longitude/Latitude Longitude: -73.7748639601594 **Latitude:** 41.30768401599379

The approximate address of the point you clicked on is:

10598, Yorktown Heights, New York

County: Westchester Town: Yorktown

USGS Quad: MOHEGAN LAKE

Freshwater Wetlands Checkzone

This location is in the vicinity of one or more Regulated Freshwater Wetlands.

If your project or action is within or near an area with a rare animal, a permit may be required if the species is listed as endangered or threatened and the department determines the action may be harmful to the species or its habitat.

If your project or action is within or near an area with rare plants and/or significant natural communities, the environmental impacts may need to be addressed.

The presence of a unique geological feature or landform near a project, unto itself, does not trigger a requirement for a NYS DEC permit. Readers are advised, however, that there is the chance that a unique feature may also show in another data layer (ie. a wetland) and thus be subject to permit jurisdiction.

Please refer to the "Need a Permit?" tab for permit information or other authorizations regarding these natural resources.

Disclaimer: If you are considering a project or action in, or near, a wetland or a stream, a NYS DEC permit may be required. The Environmental Resources Mapper does not show all natural resources which are regulated by NYS DEC, and for which permits from NYS DEC are required. For example, Regulated Tidal Wetlands, and Wild, Scenic, and Recreational Rivers, are currently not included on the maps.

U.S. Fish and Wildlife Service **National Wetlands Inventory**

Granite Springs (NY578)



August 3, 2021

Wetlands

Estuarine and Marine Deepwater

Estuarine and Marine Wetland

Freshwater Emergent Wetland

Freshwater Forested/Shrub Wetland

Freshwater Pond

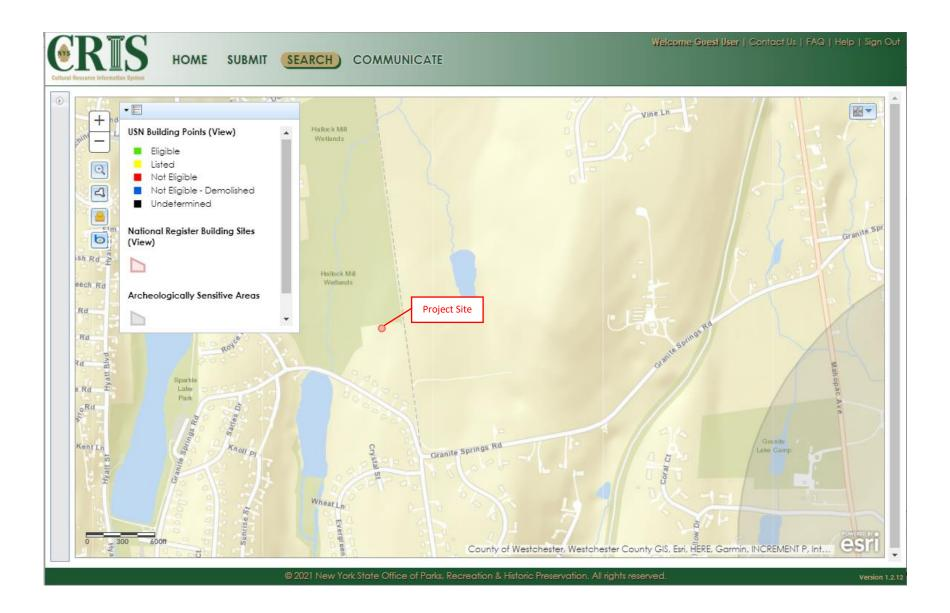
Lake

Other

Riverine

Wetlands Mapper web site.

Service is not responsible for the accuracy or currentness of the base data shown on this map. All wetlands related data should be used in accordance with the layer metadata found on the



Maureen Bowman

From: towernotifyinfo@fcc.gov

Sent: Wednesday, August 10, 2022 11:45 PM

To: Maureen Bowman

Subject: Section 106 Notification of SHPO/THPO Concurrence- Email ID #7328960

Follow Up Flag: Follow up Flag Status: Completed

This is to notify you that the Lead SHPO/THPO has concurred with the following filing:

Date of Action: 08/10/2022

Direct Effect: No Historic Properties in Area of Potential Effects (APE) Visual Effect: No Historic Properties in Area of Potential Effects (APE)

Comment Text: NYSHPO concurs with recommended finding. Reveiwed by NYSHPO.

File Number: 0010137125 TCNS Number: 246515

Purpose: New Tower Submission Packet

Notification Date: 7AM EST 07/21/2022

Applicant: Homeland Towers, LLC

Consultant: EnviroBusiness Inc. d/b/a EBI Consulting (EBI 6122001959)

Positive Train Control Filing Subject to Expedited Treatment Under Program Comment: No

Site Name: Granite Springs / NY578 Site Address: Granite Springs Road

Detailed Description of Project: Proposed construction of a new telecommunications monopole tower and compound resulting in ground disturbance. Please see Attachment 4 of this filing for project design details. (EBI # 6122001959)

Site Coordinates: 41-18-27.1 N, 73-46-29.2 W

City: Yorktown

County: WESTCHESTER

State:NY

Lead SHPO/THPO: New York State Historic Preservation Office

NOTICE OF FRAUDULENT USE OF SYSTEM, ABUSE OF PASSWORD AND RELATED MISUSE

Use of the Section 106 system is intended to facilitate consultation under Section 106 of the National Historic Preservation Act and may contain information that is confidential, privileged or otherwise protected from disclosure under applicable laws. Any person having access to Section 106 information shall use it only for its intended purpose. Appropriate action will be taken with respect to any misuse of the system.